

The Bruce Freeman Rail Trail Sudbury, MA A Visual History 2014-2023

Courtesy of Len Simon

2014: Lawn sign asking Town Meeting for funding the design of the Bruce Freeman Rail Trail.



Sudbury's

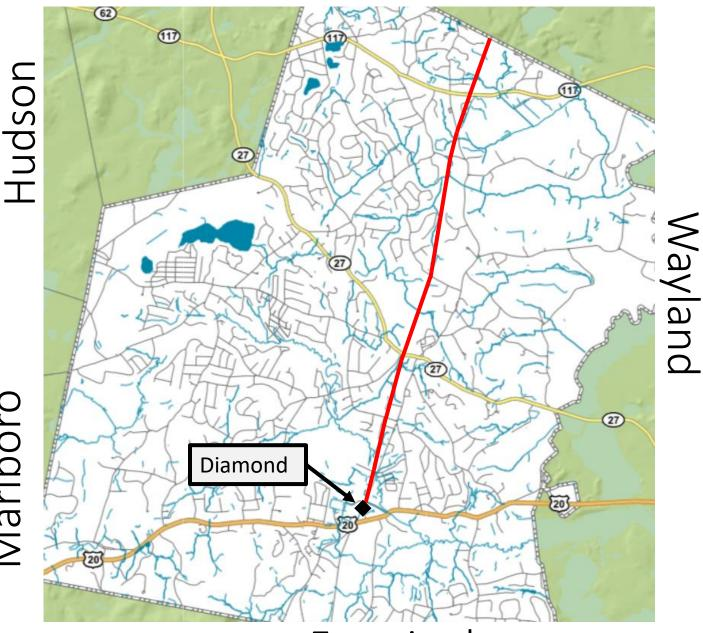
segment of the

Bruce Freeman Rail Trail

FEATURES

- 4.4 miles of paved path
 From Concord/Sudbury line to Station
 Road (the diamond)
- Trail is 10 feet wide with 2-foot shoulders
- Trail is fully ADA accessible
- Brook crossings at Pantry Brook and Hop Brook
- Trail is 100% emergency vehicle accessible end-to-end

Concord



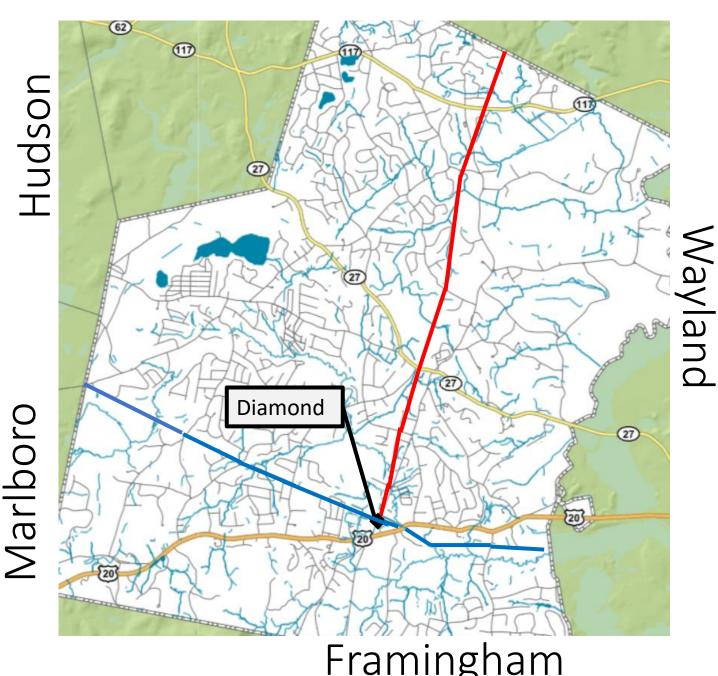
Framingham

The two Rail Trails in Sudbury


The Bruce Freeman Rail
Trail (in red) and the
Mass Central Rail Trail (in
blue) are now being
constructed.

They will intersect at the "diamond," just north of Route 20 (in yellow), near Union Ave.

Concord










August 14, 2019: Digging test pits south of Hudson Road.



August 9, 2018: Inspecting railroad bridge over Hop Brook.



August 9, 2018: Looking south from Old Lancaster Rd. toward Hop Brook.










September 9, 2019: Equipment for test borings near Pantry Brook.



March 10, 2021: Looking north at Pantry Road crossing toward Rt. 117.



March 11, 2023: Signs on Morse Road

Construction begins

January 23, 2023: At the diamond, looking north. Clearing vegetation at first day of construction of the Bruce Freeman Rail Trail.



Construction begins

January 23, 2023: At the diamond, looking north. Clearing vegetation at first day of construction of the Bruce Freeman Rail Trail.














February 22, 2023: Dissembling the rails near Hudson Road.





















Lori Capone, Conservation Coordinator at an inspection on March 7, 2023, near Hudson Road.











March 28, 2023, Specialized equipment removing rails for salvage or reuse, Ti Sales.











March 28, 2023: Looking north from the diamond, the crossing of BFRT and Mass Central Rail Trail.

Note: Preserved railroad artifacts at left.















April 24, 2023: Surveying the corridor north of Codger Lane.












May 14, 2023: Rail rest historic artifact adjacent to trail. Rails placed for future use when corridor was an active railroad.







May 14, 2023: Preserved artifacts, switch and cross track near the diamond.








May 14, 2023: Granite mile marker, north of Codger Lane.







May 19, 2023: Grading and preparing the trail north of Codger Lane.





June 19, 2023: Mile marker artifact along Mass Central Rail Trail near intersection with BFRT.

'B' Boston

'20' is for miles away




June 19, 2023: Mile marker artifact along Mass Central Rail Trail near intersection with BFRT.

'N' Northampton '84' is for miles away









July 18, 2023: Mass DOT personnel inspecting culvert near Morse Road intersection.




July 19, 2023: looking north, surface preparation at Morse Road intersection.




July 19, 2023: Prefab section of Pantry Brook bridge, near Morse Road intersection.



July 19, 2023: AA Will and Mass DOT personnel near Morse Road intersection.




















August 7, 2023: Leveling and grading of subsurface material at Old Lancaster Rd.

September 8, 2023, Looking south from Ti Sales across Hudson Road, toward Old Lancaster Road.



August, 2023: Looking north from Hudson Road, at Ti Sales, note siding artifact preserved at left.





August 23, 2023: North end of Hop Brook bridge abutment, year of construction.



August 28, 2023: Construction of Hop Brook bridge.





September 26, 2023: Paving of BFRT begins, south of Old Lancaster Rd.

