Environmental Monitor Construction Site Inspection Report MassDOT Project #608164 Construction Contract # 119678 EM Report #36

Project Description: Bruce Freeman Rail Trail Right-of-Way

Permit Description(s): Order of Conditions (MGL Chapter 131, Section 40 and 310 CMR 10.00, Mass DEP File No. 301-1362); 2022 EPA NPDES General Permit for Discharges from Construction Areas; U.S. Army Corps of Engineers Permit No NAE-2021-01975.

I. General Project Information

Project Name: Bruce Freeman Rail Trail - Phase 2d - Sudbury				
Date of Inspections:	e of Inspections: 12/2/2024			
Bi Weekly/ Monthly Period Covered: December Weekly Inspection #1				
Inspector's Name(s):	Anna Haznar			
Inspectors' Contact Information:	ahaznar@beta-inc.com			

			Weather Information			
	Inspection #1	Inspection #2	Inspection #3	Inspection #4	Inspection #5	Inspection #6
WeatherUnderground_	Inspector:	Inspector:	Inspector:	Inspector:	Inspector:	Inspector:
Type of Inspection (i.e. non-storm event, pre- storm event, during-storm event or post- storm event):	Post-storm					
Number of days since last rain event greater than .25"	4					
Has there been a storm event since the last inspection?	Yes					
If yes, please provide storm start date, storm duration, and approx amount of						
Storm 1:	November 28th (14 hours 1.7")					
Storm 2:						
Storm 3:						
Storm 4:						
Weather at the time of inspection (i.e. clear, overcast, cloudy, rain, sleet, fog, snow,	Clear					
Temperature: Unusual Conditions (drought, severe storm):	34					
Have any discharges occurred since the last inspection report?	No					
If yes, please describe:						

Note: Inspections should only be conducted on days during work hours while RE or ARE is onsite. The EM should contact the RE to address any immediate corrective actions.

III Conora	Doccrintion	of Construction Status	
III. Genera	i Describtion	or construction status	

12/2/2024 - At the time of the Site visit, no work was occurring.

IV.	Status	of	Exist	ing	BMPs

Control Measure (These are examples; list	Cleaning or Repair Needed (yes	Comments/Recommendations from the EM
measures specific to the project)	no n/a)	Comments/Recommendations from the ENI
Perimeter Controls	Yes	Perimeter erosion and sedimentation control measures were installed at the commencement of the Project and are in varying conditions across the Site; however, they were generally observed to be degraded. Perimeter controls were generally in degraded condition along culverts, streams, and cattle crossings. New perimeter controls were added on 6/27/2024 at Stations 310+00 through 311+00 as requested. New erosion controls have been installed between the path and the crushed stone shoulders at Station 216+00 to 217+50. Areas that still require stabilization do not appear to be at risk for erosion due to surrounding vegetation upgradient of Resource Areas.
Inlet Protection Measures	No	
Stabilized Construction Entrances	No	
Stockpile Protections	No	
Dust Control	No	
Street Sweeping	Yes	Crushed stone was observed on the path throughout the Project in varying volumes.
Dewatering Controls	No	
Construction Equipment and Material Storage	No	
Construction and Domestic Waste Storage and Collection	No	
Location of Sanitary Waste Facilities	No	
Washout Areas	No	
Fertilizers, Herbicides, and Landscape	N/A	
Stabilization of Exposed Soil	Yes	Varying degrees of stabilization are present within areas that were constructed/graded as part of the Project. Seed has been applied to multiple locations of exposed soil throughout the path. Erosion control blankets have been installed on the slope near Station 165+00 to 167+00 and Station 217+45. Loam that was applied to the streambank at Station 215+00 to 217+00 requires further stabilization.
Overall Adherence to Environmental Permits	Yes	As noted in Action Items 41 and 42, it appears that work has been conducted beyond the limits of work approved under the Order of Conditions. These areas will require coordination amongst the Project Team to confirm if any restoration is required. A Site walk was conducted with BETA staff, MassDOT staff and the Conservation Agent on 11/19/2024 to discuss potential resolutions for compliance issues.
	Note	: Use station numbers, wetland ID or other means to determine locations of BMP's that need repairs.

V. Compliance Table - Compliance Action Items

V. 1. Compliance Action Items Observed During the One Month Reporting Period Ending [December 31, 2024].

Current Open and Closed Compliance Action Items Observed During the Reporting Period Ending [June 30, 2024]. For those items within the most current two week period, color the Item in blue, as shown on lines 48-50 as an example. RED text indicates that the item is outstanding. Once item is resolved, place resolution date in 'Recommended Resolution/Resolution Date' column, convert to BLACK text, and move to the bottom of the Action Item list. Place resolution date on TOP of resolution action. Each Compliance Action Item is assigned a unique number only to be used to reference that item for the duration of the project. Separate but related Action Items will be labeled in an "Item Number-1 and Item Number-2" manner or similar. Completed action items can be removed once they have appeared in the Bi-Weekly Report to MassDEP

"<u>Urgent</u>" - Needs to be completed immediately, "<u>High</u>" - Needs to be completed within 7 days and has short-term potential to impact resource areas, "<u>Low</u>" - Needs to be completed within 7 days with minimal potential to impact resource areas

Item	Location/ Description	Observation Date	Resolution Due Date	Recommended Resolution / Resolution Date	Comments/Updates
62	Loam and seed were applied to the streambank at Station 216+00 to 217+00 and requires further stabilization	11/25/2024	12/2/2024	An erosion control blanket should be installed along this slope.	12/2/2024 - Loam and seed have been applied to the streambank at Station 215+00. Stabilization is required at Stations 215+00 to 217+00.
61	Invasive vegetation including Japanese knotweed (Reynoutria japonica), bittersweet (Celastrus orbiculatus), bush honeysuckle (Lonicera spp.), burning bush (Euonymus alatus), purple loosestrife (Lythrum salicaria), glossy buckthorn (Frangula alnus) and garlic mustard (Alliaria petiolata) have been observed throughout the path. Priority: High	10/22/2024	10/29/2024	Invasive Species should be removed by manual and/or chemical removal methods	10/29/2024 - Invasive species are present throughout the trail both within upland and Resource Areas. Populations of glossy buckthorn and purple loosestrife are present within the wetland replication area. 11/5/2024 - Observation remains. See update from 10/29/2024. 11/12/2024 - Observation remains. Invasive species are still present throughout the trail. Some invasives have been observed with no leaves due to winter die back. 11/19/2024 - Observation remains. Further invasive species management will be required during the next growing season. 11/25/2024 - Observation remains. 11/25/2024 - Observation remains.
57-1	Japanese hops (Humulus japonicus) has been observed throughout the Project and requires removal Priority: High	10/22/2024	10/29/2024	The Contractor should manage remaining Japanese hops by hand pulling and the application of herbicide.	10/22/2024 - This Action Item has been reopened due to observations of both dead and living Japanese hops in select locations along the Project. BETA and MassDOT will coordinate further with the Sudbury Conservation Agent to clarify the extents of remaining living vegetation as removal efforts progress. 10/29/2024 - Plants that were observed as alive along Route 117 during the last inspection were observed to be withing due to winter die back. 11/5/2024 - Observation remains. See update from 10/29/2024. 11/12/2024 - See update from 10/29/2024. 11/19/2024 - Observation remains. See update from 10/29/2024. Management of Japanese hops should occur during the next growing season. 11/22/2024 - Observation remains. 11/25/2024 - Observation remains. 12/2/2024 - Observation remains.

53	Stone was observed requiring removal from the swale on the east side of the trail at Station 172+00 to 173+00 Priority: High	7/29/2024	8/6/2024	Remove stone from the swale.	8/5/2024 - Observation remains. 8/7/2024 - Observation remains. 8/12/2024 - Observation remains. Material was observed to have migrated within the swale to Station 173+50. 8/16/2024 - Stone is still present within the swale. 8/20/2024 - Observation remains. Crushed stone has migrated further down the swale to Station 171+50. 8/27/2024 - Observation remains. Stone is still present within the swale. 9/3/2024 - Observation remains. 9/10/2024 - Observation remains. 9/10/2024 - Observation remains. 9/16/2024 - Observation remains. The contractor indicated that the stone within the swale would be hand removed. 9/23/2024 - Observation remains. 11/2/2024 - Observation remains. Stone is still present within the swale would be hand removed. 9/23/2024 - Observation remains. Stone is still present within the swale. 10/4/2024 - Observation remains. Stone is still present within the swale. 10/8/2024 - Observation remains. Stone is covered with vegetation in some areas. 10/22/2024 - Observation remains. Stone is covered with vegetation in some areas. 10/29/2024 - Observation remains. 11/5/2024 - Observation remains. 11/12/2024 - Observation remains. 11/12/2024 - Leaf litter has completely covered the stone in this location. The Contractor should indicate if stone has been removed from this location. 11/19/2024 - See previous update. 11/22/2024 - Observation remains. Stone is still present within the swale and requires removal. Leaf litter is currently covering a majority of the stone. 11/25/2024 - Observation remains. Stone is present within the swale under leaf litter.
47	Slope stabilization required due to condition of compost filter tubes at Station 265+50 and 273+00 Priority: High	6/7/2024	6/14/2024	Stabilize the slope with the approved seed mixture and provide interim stabilization such as straw mulch.	6/14/2024 - Observation remains. 6/24/2024 - Observation remains. 6/24/2024 - Observation remains. 6/27/2024 - Observation remains. 7/8/2024 - Observation remains. 7/8/2024 - Observation remains. 7/15/2024 - This area could not be assessed due to paving operations ongoing during the inspection. 7/22/2024 - Observation remains. 8/5/2024 - Observation remains. 8/5/2024 - Observation remains. 8/5/2024 - Observation remains. 8/12/2024 - Observation remains. 8/20/2024 - Observation remains. 8/20/2024 - Observation remains. 9/20/2024 - Observation remains. 9/3/2024 - Observation remains. 9/10/2024 - Observation remains. 9/10/2024 - Observation remains. 9/21/2024 - Observation remains. 9/27/2024 - Observation remains. 9/27/2024 - Observation remains. 9/27/2024 - Observation remains. The contractor indicated hydroseed will be applied here soon. 10/4/2024 - Observation remains. The contractor indicated hydroseed will be applied here soon. 10/4/2024 - Observation remains. Hydroseed has not been applied to this area. 10/8/2024 - Observation remains. Hydroseed has not been applied to this area. 10/8/2024 - Observation remains. Soe previous update. 10/22/2024 - Observation remains. Soe previous update. 11/12/2024 - Observation remains. Soe previous update. 11/15/2024 - Observation remains. See previous update. 11/15/2024 - Observation remains. See previous updates. 11/12/2024 - Observation remains. See previous updates. 11/25/2024 - Observation remains. See previous updates.

34	Sediment is eroding downhill from behind the cemented stone masonry wall at Station 217+45 Priority: Low	5/28/2024	6/4/2024	Apply seed and temporarily stabilize the soils along the slope with straw, jute netting, etc.	5/31/2024 - Observation remains. 6/17/2024 - Observation remains. 6/17/2024 - Observation remains. 6/17/2024 - Observation remains. 6/17/2024 - Observation remains. 6/27/2024 - Observation remains. 6/27/2024 - Rills were raked, loam was added, and hydroseed was applied. 6/78/2024 - Observation remains. 6/27/2024 - See previous update. 7/8/2024 - See previous update. 7/8/2024 - Additional hydroseed is required due to washouts. 7/22/2024 - Observation remains. 8/7/20204 - Observation remains. 8/7/2024 - Observation remains. 9/1/2024 - Observation remains. See update from 9/3/2024. 10/1/2024 - Observation remains. See update fr
----	--	-----------	----------	---	--

32 WF#2 224+(5/21/2024	5/28/2024	Remove all material and provide stabilization of the area with the approved wetland seed mixture. Straw should also be placed for interim stabilization.	5/28/2024 - Observation remains. 5/31/2024 - Observation remains. 6/1/2024 - Observation remains. 6/1/2024 - Observation remains. 6/1/2024 - Observation remains. 6/1/2024 - Observation remains. 6/2/2024 - Observation remains. 7/8/2024 - Germination was observed and the area will be monitored for stabilization. 7/15/2024 - See previous update. 7/15/2024 - Observation remains. 7/22/2024 - Observation remains. 8/5/2024 - Observation remains. 8/5/2024 - Observation remains. 8/5/2024 - Observation remains. 8/5/2024 - Observation remains. 8/12/2024 - Observation remains. 8/12/2024 - Observation remains. 8/16/2024 - Observation remains. 8/20/2024 - Observation remains. 8/20/2024 - Observation remains. 8/20/2024 - Observation remains. 8/20/2024 - Observation remains. 9/3/2024 - Observation remains. 9/3/2024 - Observation remains. 9/16/2024 - Observation remains. Solls require stabilization at this location. 9/2/2024 - Observation remains. Hydroseed has not been applied to this area. 10/8/2024 - Observation remains. Hydroseed has not been applied to this area. 10/16/2024 - Observation remains. Hydroseed has not been applied to this area. 10/2/2024 - Observation remains. Hydroseed has not been applied to this area. 10/2/2024 - Observation remains. Hydroseed has not been applied to this area. 10/2/2024 - Observation remains. Hydroseed has not been applied to this area. 10/2/2024 - Observation remains. Hydroseed has not been applied to this area. 10/2/2024 - Observation remains. Hydroseed has not been applied to this area. 10/2/2024 - Observation remains. Hydroseed has not been applied to this area. 11/2/2024 - Observation remains. No germination has been observed in this area. 11/2/2024 - Observation remains. No germination has been o
------------------	--	-----------	-----------	--	--

6	Exposed sediment slope at Station 172+00 to 175+00 Priority: High	5/8/2024	5/15/2024	Install temporary sediment controls along the slope such as jute netting and/or straw following the application of seed.	5/16/2024 - Observation remains. 5/21/2024 - Partial germination was observed. 5/21/2024 - Further earthwork has occurred and soils require stabilization. 6/17/2024 - Further earthwork has occurred and soils require stabilization. 6/17/2024 - Observation remains. 6/17/2024 - Observation remains. 6/17/2024 - Observation remains. 6/27/2024 - Observation remains. 6/27/2024 - Observation remains. 6/27/2024 - Observation remains. 6/27/2024 - Date are has been regraded and loam has been spread. New trees have been planted upgradient of the swale. Stabilization is still required. 7/8/2024 - Jute netting has been installed over the applied seed, and the area will be monitored for germination. 7/15/2024 - Observation remains. 7/29/2024 - Observation remains. 8/5/2024 - Observation remains. 8/5/2024 - Observation remains. 8/7/2024 - Observation remains. 8/7/2024 - Observation remains. 8/16/2024 - Observation remains. 8/16/2024 - Observation remains. 8/16/2024 - Observation remains. 8/20/2024 - Observation of the approved seed mixture is required at this location. 8/27/2024 - Observation remains. 8/20/2024 - Observation remains. See 9/3/2024 update. 9/21/2024 - Observation remains. See 9/3/2024 update. 9/21/2024 - Observation remains. See pudate from 10/4/2024. 10/4/2024 - Observation remains. See update from 10/4/2024. 10/4/2024 - Observation remains. See update from 10/4/2024. 10/2/2024 - Observation remains. See pudate from 10/4/2024. 10/2/2024 - Observation remains. See pudate from 10/4/2024. 10/2/2024 - Observation remains. See pudate from 10/4/2024. 11/5/2024 - Observation remains. See pudate fr
---	---	----------	-----------	--	--

43	Overtopped compost filter tubes and exposed soils beyond the limits of work at Station 105+00 Priority: High	6/7/2024	6/14/2024	Stabilize the area with the approved seed mixture and provide interim stabilization such as straw mulch.	6/14/2024 - Observation remains. 6/14/2024 - Observation remains. 6/24/2024 - Observation remains. 6/24/2024 - Observation remains. 6/27/2024 - Observation remains. 7/15/2024 - Observation remains. 7/15/2024 - Observation remains. 7/29/2024 - Observation remains. 8/5/2024 - Observation remains. 8/5/2024 - Observation remains. 8/5/2024 - Observation remains. 8/12/2024 - Observation remains. 8/12/2024 - Observation remains. 8/12/2024 - Observation remains. 8/12/2024 - Observation remains. 8/20/2024 - Application of the approved seed mixture is required at this location. 8/16/2024 - Observation remains. 9/3/2024 - Observation remains. 9/3/2024 - Observation remains. 9/10/2024 - Observation remains. 9/10/2024 - Observation remains. 9/12/2024 - Observation remains. 9/23/2024 - Observation remains. 9/23/2024 - Observation remains. 9/24/2024 - Observation remains. 10/4/2024 - Observation remains. 10/4/2024 - Observation remains. 10/4/2024 - Observation remains. Germination has not been observed. 10/15/2024 - Observation remains. Germination has not been observed. 10/15/2024 - Observation remains. Some germination has been observed but the area is not considered stabilized. 10/15/2024 - Observation remains. Some germination has been observed but the area is not considered stabilized. 11/15/2024 - Observation remains. Some germination has been observed but the area is not considered stabilized. 11/15/2024 - Observation remains. Some germination has been observed but the area is not considered stabilized. 11/12/2024 - Observation remains. Some germination has been observed but the area is not considered stabilized. 11/12/2024 - Observation remains. Some germination has been observed but the area is not considered stabilized. 11/12/2024 - Observation remains. Some germination has been observed but the area is not considered stabilized. 11/12/2024 - Observation remains. Soe germination has been observed but the area is not considered stabilized. 11/12/2024 - Observation remains. See previous update. 11/12/2024 - Observatio
----	--	----------	-----------	--	--

V.2. On Going (Longer-Term) Compliance Items

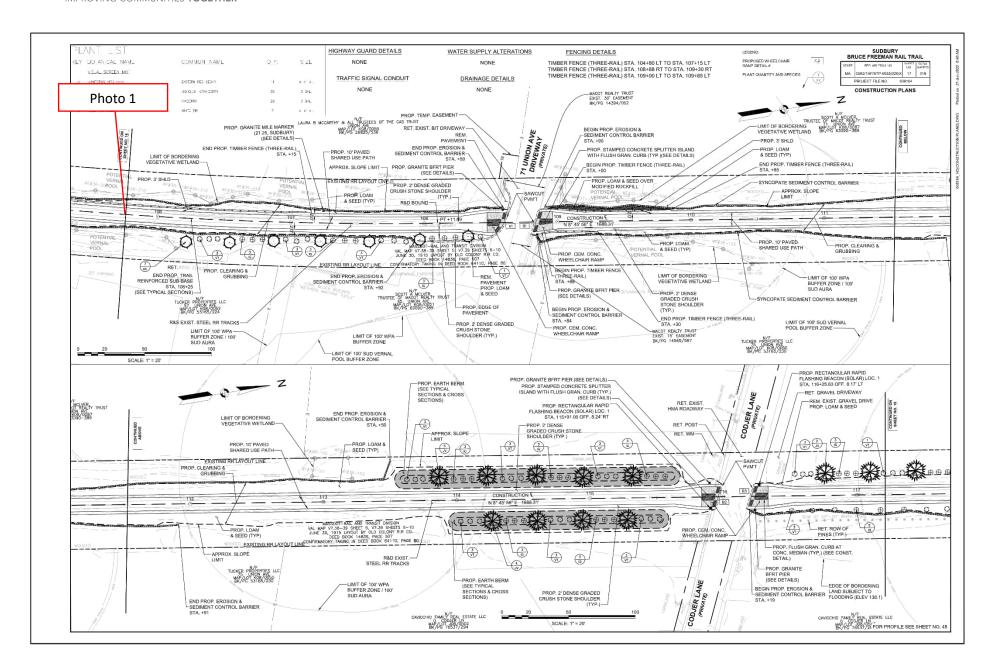
Typically, these items require coordination with MassDEP. If so, remove once approval is obtained from MassDEP

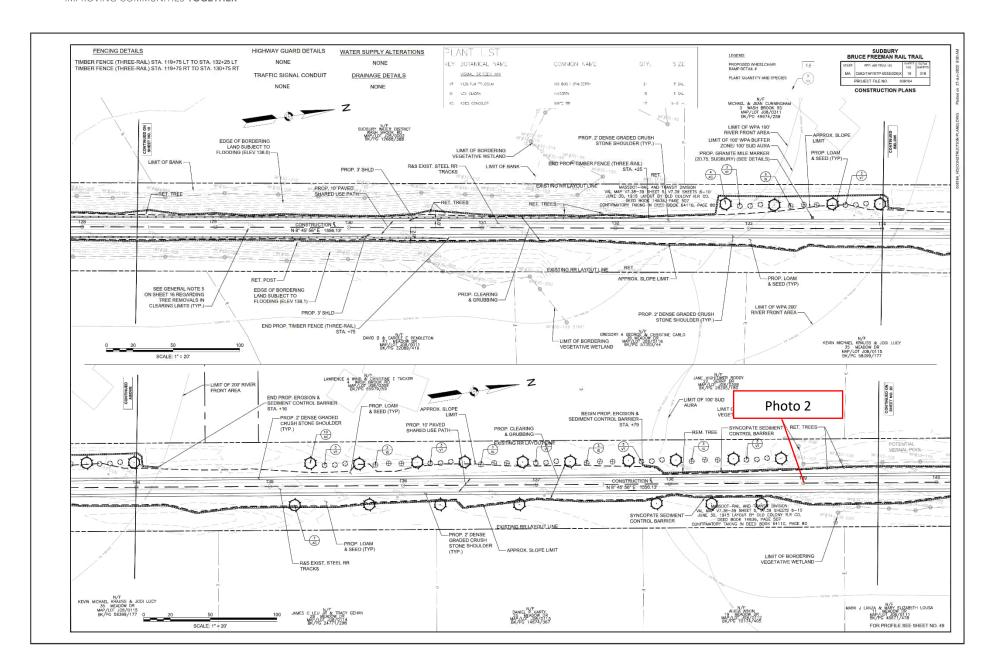
Itei	n Location/ Description	Observation Date	Resolution Due Date	Recommended/Discussed Resolution	Comments/Updates
555	Multiple locations of exposed soils along the Project corridor require stabilization Priority: High	9/3/2024	9/10/2024	The contactor should apply the approved seed mixture to areas of exposed soils and place straw.	9/3/2024 - Herbicide application caused multiple areas along the path to be no longer stabilized. If thatch is present in these locations the thatch should be removed before seeding occurs. A location near Station 320+50 has been cleared outside of the limit of work and requires stabilization. Other areas along the path where seed did not germinate should be placed on the areas of exposed soil. 9/10/2024 - Observation remains, see previous update. A few locations along the trail have been hydroseeded but a majority of the locations of exposed soil require seed and stabilization. 9/16/2024 - Observation remains. The contactor indicated areas of bare soil will be hydroseeded. 9/23/2024 - Observation remains. The contactor indicated areas of bare soil will be hydroseeded. 9/23/2024 - Observation remains. The contactor rended out and indicated all areas of exposed soils south of Hudson Road were hydroseeded after the inspection occurred. 10/4/2024 - All areas south of Hudson Road were not seeded using hydroseed; hydroseed was applied in a few locations, but there are still large areas of exposed soil both south and north of Hudson Road that require seeding. Thatch was not removed in any areas before hydroseed was applied. The contractor should provide the tag from the seed mix that was used to the Conservation Commission to ensure that the required native seed mix was used per the design plans. Once vegetation has sufficiently stabilized, this item will be closed. 10/8/2024 - Observation remains. See update from 10/4/2024. No additional hydroseed has been applied since the last inspection. No germination has been observed in a few locations where hydroseed has been applied since the last inspection. Some germination has been observed in a few locations where hydroseed has been applied since the last inspection. Some germination has been observed in a few locations where hydroseed has been applied since the last inspection. Some germination has been observed in a few locations where hydroseed has been applied since

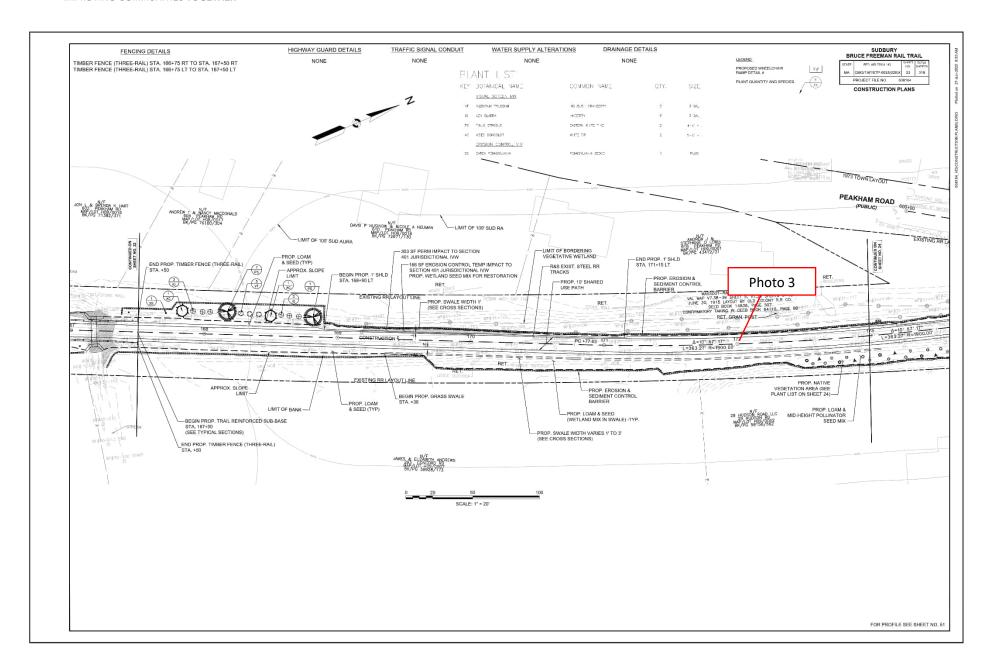
58	Crushed stone used for the dense graded crush stone shoulders has been observed as migrating both onto the path, off the sides of the path, and into the adjacent Resource Areas throughout the Project Priority: High	8/7/2024	8/14/2024	Remove all crushed stone from Resource Areas and develop a plan to cease discharges of stone.	8/12/2024 - Crushed stone is still present in varying amounts throughout the path and on the sides of the path. 8/16/2024 - Crushed stone has been removed from some adjacent resource areas but is still observed as migrating onto and off of the path in multiple locations throughout the Project. 8/27/2024 - Crushed stone has been observed as migrating from the shoulders throughout the path. 9/3/2024 - Crushed stone has been observed as migrating from the shoulders throughout the path. 9/3/2024 - Crushed stone was observed as migrating both onto the path and off the side of the path in multiple locations. Stone was observed to have discharged to the cattle crossing at Station 190+50 and within the streambed at Station 215-00 to 216-00. Crushed stone was observed to have been placed on the root system of a fallen tree at Station 310-00 near Bank flag #8F4-108. 9/10/2024 - Observation remains. Crushed stone is still present within the cattle crossing, the streambed, and on the root system of the fallen tree. Crushed stone continues to migrate on to and off of the path. 9/16/2024 - Observation remains. The contractor indicated the locations where crushed stone has migrated off the path will be hand removed and crushed stone will be swept off the path prior to the opening of the trail. 9/3/2024 - Observation remains. It does not appear as though crushed stone that has migrated onto or off of the path has been removed in any location along the Project. More crushed stone has migrated onto the path throughout significant portions of the path. 9/2/2024 - Observation remains. Crushed stone is still located on the side of the path and on the path in varying amounts. 10/4/2024 - Observation remains. Crushed stone is still present in multiple locations on and off the sides of the path. 10/2/2024 - Observation remains. Crushed stone is still present in multiple locations on and off the sides of the path. 10/2/2024 - Observation remains. Crushed stone is still present in multiple locations on and off the sides of the path. 11/
----	--	----------	-----------	---	--

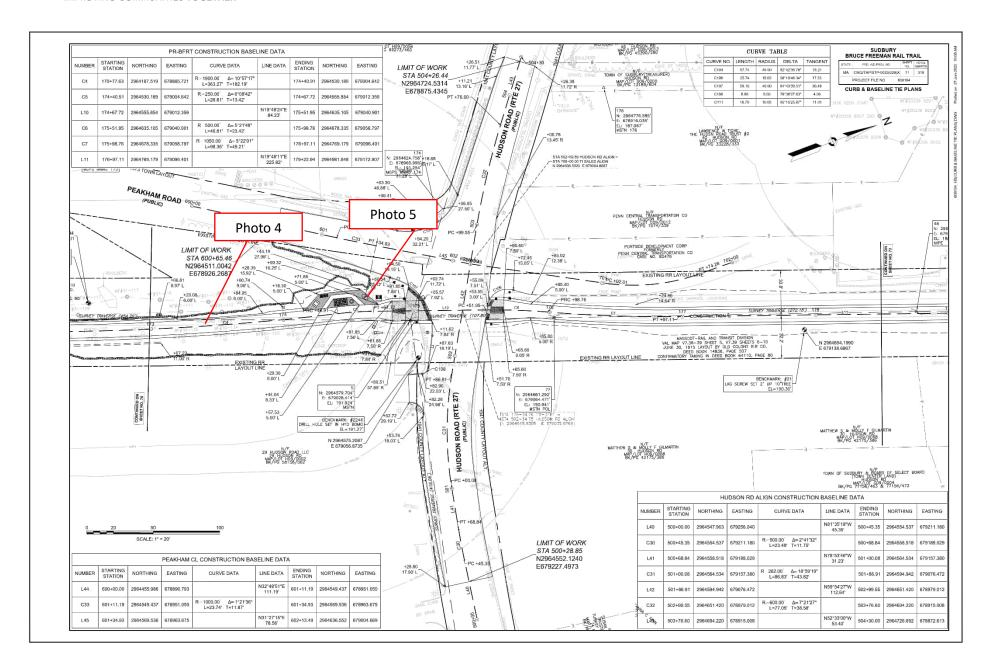
42	Riprap slope extends beyond limits of work along the WF1 Series wetland near flags 103 to 107 Priority: High	5/28/2024	6/4/2024	The Contractor should confirm if this work was permitted by the Conservation Commission, as it does not appear to be a part of the approved plans/impacts. MassDOT should be consulted on next steps regarding notification and potential restoration.	5/31/2024 - Observation remains. 6/7/2024 - Observation remains. 6/14/2024 - Riprap slope has been altered and active construction is repairing the area. 6/11/2024 - During this inspection, additional work in support of the repair/potential replacement of an underlying pipe has was ongoing. It is recommended that the contractor confirm that they have coordinated with the Conservation Commission for this work and provide a restoration plan for the area once work is complete. 6/24/2024 - During this inspection, BETA was informed that the existing cast iron pipe was replaced with a new concrete 12-inch reinforced concrete pipe. It appears that riprap was replaced along the side slopes to mirror conditions observed prior to this inspection, the area was observed to have been rolled and prepared for paving. Hydroseed was applied and plantings were installed. 7/8/2024 - Outring this inspection, the area was observed to have been rolled and prepared for paving. Hydroseed was applied and plantings were installed. 7/8/2024 - Germination was observed and the area will be monitored for stabilization. See previous updates regarding Conservation Commission coordination. 7/15/2024 - This area could not be assessed due to paving operations ongoing during the inspection. 7/12/2024 - Observation remains. 8/5/2024 - Observation remains. 8/5/2024 - Observation remains. 8/5/2024 - Observation remains. 8/5/2024 - Observation remains. 8/12/2024 - Observation remains. 8/12/2024 - Observation remains. 8/12/2024 - Observation remains. 9/10/2024 - Observation remains. 9/10/2024 - Observation remains. 9/10/2024 - Observation remains. 10/8/2024 - Observation remains. 10/8/2024 - Observation remains. 10/2/2024 - Observation remains. 11/5/2024 - Observation remains. 11/5/2024 - Obs
----	--	-----------	----------	--	--

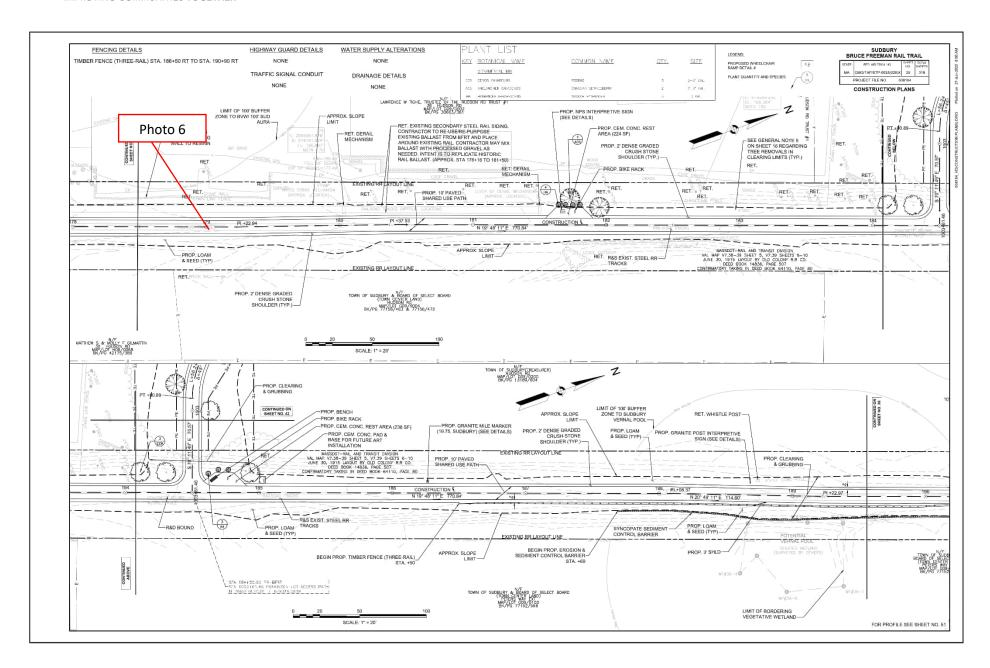
Stream Bank has been regr limit of work at Station 216 Priority: High		6/4/2024	The Contractor should confirm if this work was permitted by the Conservation Commission, as it does not appear to be a part of the approved plans/impacts. MassDOT should be consulted on next steps regarding notification and potential restoration.	5/31/2024 - Observation remains. 6/14/2024 - Observation remains. 6/14/2024 - Observation remains. 6/17/2024 - Observation remains. 6/24/2024 - Observation remains. 6/24/2024 - Observation remains. 6/24/2024 - Observation remains. 6/27/2024 - Observation remains. 7/8/2024 - Observation remains. 7/15/2024 - This area could not be assessed due to paving operations ongoing during the inspection. 7/22/2024 - Crushed stone and sediment continue to be discharged to the stream between Stations 215+00 and 217+00 due to overtopped and undermined compost filter tubes. 7/29/2024 - Observation remains. 8/5/2024 - Observation remains. 8/5/2024 - Observation remains. 8/12/2024 - Observation remains. Crushed stone is still present in the streambed at this location. 8/16/2024 - Observation remains. 8/20/2024 - Stone has been removed; however, additional alteration to Resource Areas beyond the limit of work continue. 8/27/2024 - Observation remains. 9/3/2024 - Observation remains. 9/23/2024 - Observation remains. 9/23/2024 - Observation remains. 9/23/2024 - Observation remains. 10/4/2024 - Observation remains. 10/4/2024 - Observation remains. 10/4/2024 - Observation remains. 10/8/2024 - Observation remains. 10/15/2024 - Observation remains. Stone is still present within the streambed at this location. 10/22/2024 - Observation remains. The event in the streambed at this location. 11/5/2024 - Observation remains. The PVC pipe that was installed at this location was observed to be covered with stone and is no longer visible near Station 215+00. Stone is still present within the streambed at this location. 11/5/2024 - Observation remains. The streambed in this location Agent in the field, further coordination between the Town and MassDOT will be required to clean/repair the culvert, as the degraded condition of the culvert
				prompted the contractor to armor the stream banks. Further coordination will also be required for restoration of banks. 11/22/2024 - Observation remains. See previous update. 11/25/2024 - Observation remains. See update from 11/19/2024. 12/2/2024 - Observation remains. See update from 11/19/2024.
Cub. con l	Data Sub-rived		ittals (Note: only filled out for monthly	banks. 11/22/2024 - Observation remains. See previous update. 11/25/2024 - Observation remains. See update from 11/19/2024. 12/2/2024 - Observation remains. See update from 11/19/2024.
Submittal	Date Submitted	VI. Agency Subm Description	ittals (Note: only filled out for monthly	banks. 11/22/2024 - Observation remains. See previous update. 11/25/2024 - Observation remains. See update from 11/19/2024. 12/2/2024 - Observation remains. See update from 11/19/2024.
Submittal	Date Submitted		ittals (Note: only filled out for monthly	banks. 11/22/2024 - Observation remains. See previous update. 11/25/2024 - Observation remains. See update from 11/19/2024. 12/2/2024 - Observation remains. See update from 11/19/2024.
Submittal	Date Submitted		ittals (Note: only filled out for monthly	banks. 11/22/2024 - Observation remains. See previous update. 11/25/2024 - Observation remains. See update from 11/19/2024. 12/2/2024 - Observation remains. See update from 11/19/2024.
Submittal	Date Submitted	Description		banks. 11/22/2024 - Observation remains. See previous update. 11/25/2024 - Observation remains. See update from 11/19/2024. 12/2/2024 - Observation remains. See update from 11/19/2024. report) Status
Submittal	Date Submitted	Description	ittals (Note: only filled out for monthly	banks. 11/22/2024 - Observation remains. See previous update. 11/25/2024 - Observation remains. See update from 11/19/2024. 12/2/2024 - Observation remains. See update from 11/19/2024. report) Status
Submittal 1. Field Sketch	Date Submitted	Description		banks. 11/22/2024 - Observation remains. See previous update. 11/25/2024 - Observation remains. See update from 11/19/2024. 12/2/2024 - Observation remains. See update from 11/19/2024. report) Status
		Description		banks. 11/22/2024 - Observation remains. See previous update. 11/25/2024 - Observation remains. See update from 11/19/2024. 12/2/2024 - Observation remains. See update from 11/19/2024. report) Status

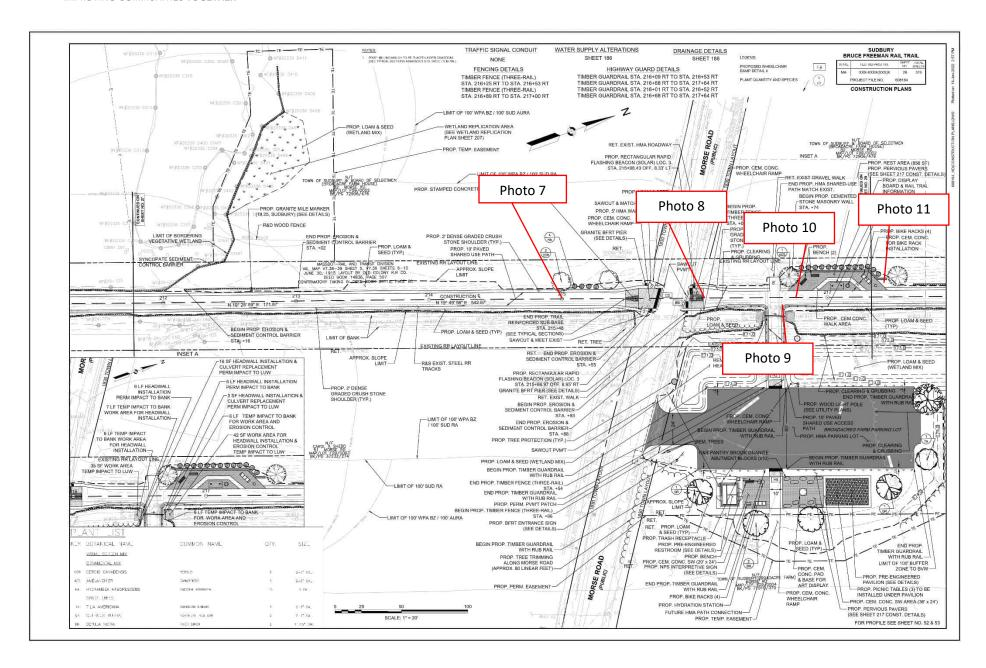


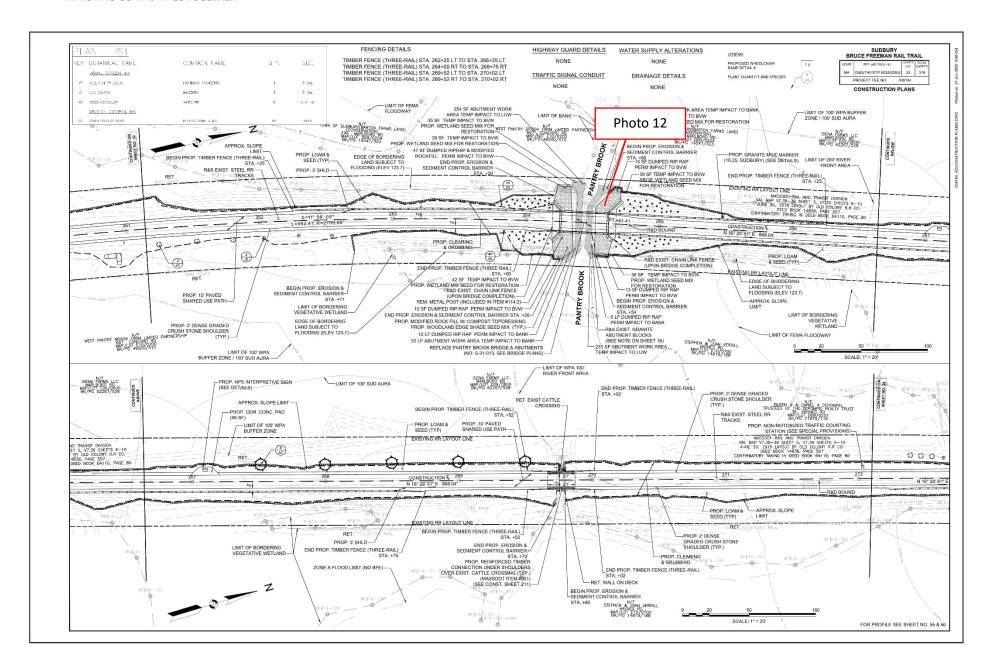


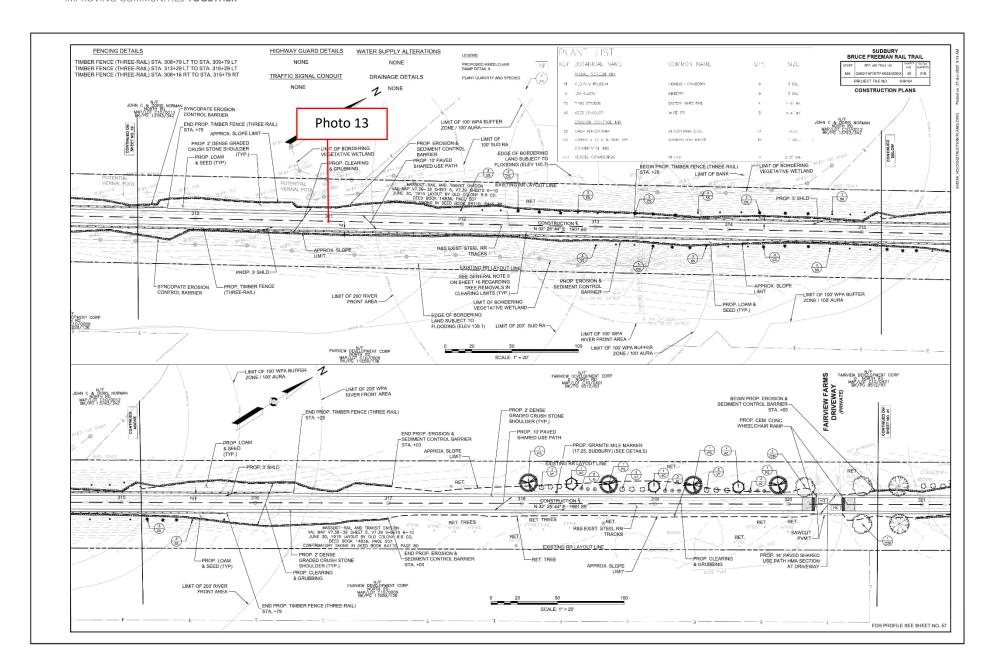


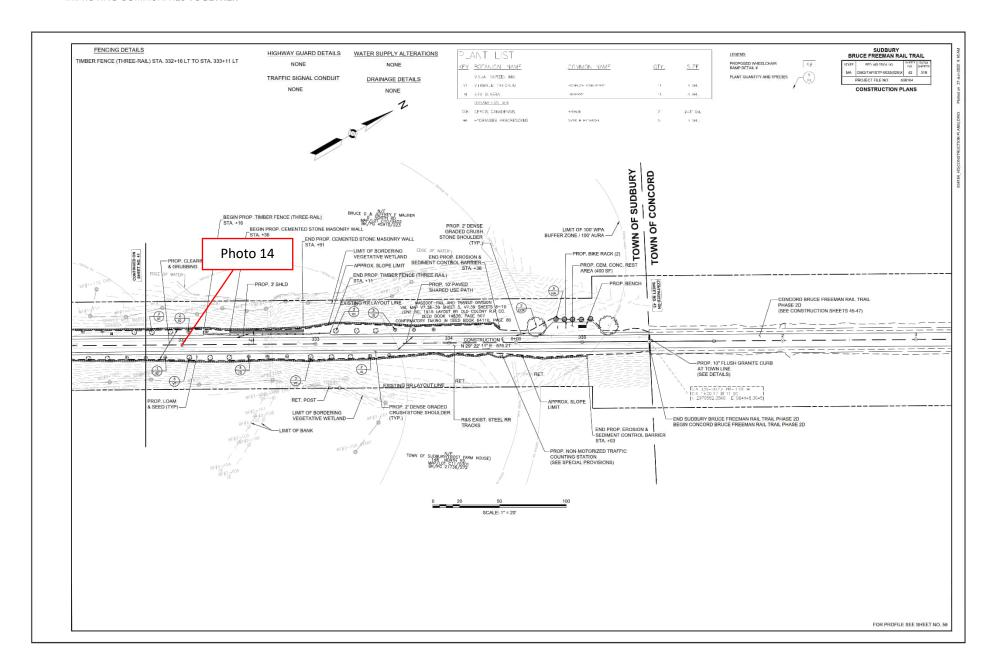














Site Location

Bruce Freeman Rail Trail Right-of-Way

BETA Project No. 24.10326.23

Photo No. 1

Date: 12/2/2024

Direction Photo Taken:

Toward the North

Description:

View of the overtopped compost filter tube beyond the limits of work at Station 105+00 per Compliance Action Item 43.



Photo No. 2

Date: 12/2/2024

Direction Photo Taken:

Toward the North

Description:

View of exposed soil at Station 139+00 that requires stabilization per Long Term Compliance Action Item 59.





Site Location

Bruce Freeman Rail Trail Right-of-Way

BETA Project No. 24.10326.23

Photo No. 3 Date: 12/2/2024

Direction Photo Taken:

Toward the South

Description:

View of stone that is covered in leaf litter and requires removal from the swale at Station 172+00 to 173+00 per Compliance Action Item 53.



Photo No. 4

Date: 12/2/2024

Direction Photo Taken:

Toward the East

Description:

View of hydroseed with some germination along slopes at Station 172+00 to 175+00 per Compliance Action Item 6.





Site Location

Bruce Freeman Rail Trail Right-of-Way

BETA Project No. 24.10326.23

Photo D No. 5

Date: 12/2/2024

Direction Photo Taken:

Toward the West

Description:

Typical view of the recently installed hydration station at Station 174+50, hydration stations have been installed in multiple locations along the path.



Photo No. 6 Date: 12/2/2024

Direction Photo Taken:

Toward the East

Description:

View of a location where hydroseed was recently applied with no observable germination and crushed stone that requires removal at Station 179+00 per Long Term Compliance Action Item 58 and 59.





Site Location Bruce Freeman Rail Trail Right-of-Way

BETA Project No. 24.10326.23

Photo No. 7 Date: 12/2/2024

Direction Photo Taken:

Toward the North

Description:

View of newly placed loam that requires stabilization at Station 215+00 per Compliance Action Item 62.



Photo No. 8

Date: 12/2/2024

Direction Photo Taken:

Toward the South

Description:

View of the location where the stream bank has been regraded beyond the limits of work and where stabilization of the newly placed loam is required at Station 216+00 per Long Term Compliance Action Item 41 and 62.





Site Location

Bruce Freeman Rail Trail Right-of-Way

BETA Project No. 24.10326.23

Photo No. 9

Date:

12/2/2024

Direction Photo Taken:

Toward the West

Description:

Typical view of the recently installed signs near the Morse Road parking lot at Station 216+50, interpretive signs have been installed in multiple locations along the path.



Photo

Date:

No. 10 12/2/2024

Direction Photo Taken:

Toward the South

Description:

View of newly placed loam that requires stabilization at Station 217+00 per **Compliance Action** Item 62.





Site Location

Bruce Freeman Rail Trail Right-of-Way

BETA Project No. 24.10326.23

Photo No. 11

Date: 12/2/2024

Direction Photo Taken:

Toward the West

Description:

View of the slope where hydroseed was applied at Station 217+45 per **Compliance Action** Item 34.



Photo

Date: **No. 12** | 12/2/2024

Direction Photo Taken:

Toward the Northwest

Description:

View of the bank of Pantry Brook with hydroseed and no observable germination at Station 264+50 per Long Term **Compliance Action** Item 59.





Site Location

Bruce Freeman Rail Trail Right-of-Way

BETA Project No. 24.10326.23

Photo No. 13

Date: 12/2/2024

Direction Photo Taken:

Toward the West

Description:

View of placed loam that requires stabilization at Station 311+00 per Long Term Compliance Action Item 59.



Photo No. 14

Date: 12/2/2024

Direction Photo Taken:

Toward the South

Description:

View of the riprap slope that extends beyond the limit of work along the WF1 Series wetland and hydroseed with no germination at Station 332+00 per Long Term Compliance Action Item 42.

