#### Environmental Monitor Construction Site Inspection Report MassDOT Project #608164 Construction Contract # 119678 EM Report #32

Project Description: Bruce Freeman Rail Trail Right-of-Way

Permit Description(s): Order of Conditions (MGL Chapter 131, Section 40 and 310 CMR 10.00, Mass DEP File No. 301-1362); 2022 EPA NPDES General Permit for Discharges from Construction Areas; U.S. Army Corps of Engineers Permit No NAE-2021-01975.

#### I. General Project Information

Project Name:	Bruce Freeman Rail Trail - Phase 2d - Sudbury		
Date of Inspections: 11/19/2024			
Bi Weekly/ Monthly Period Covered: November Weekly Inspection #3			
Inspector's Name(s):	Anna Haznar		
Inspectors' Contact Information:	ahaznar@beta-inc.com		

	II. Weather Information					
	Inspection #1	Inspection #2	Inspection #3	Inspection #4	Inspection #5	Inspection #6
<u>WeatherUnderground</u>	Inspector: Anna Haznar 11/5/2024	Inspector: Anna Haznar 11/12/2024	Inspector: Anna Haznar 11/19/2024	Inspector:	Inspector:	Inspector:
Type of Inspection (i.e. non-storm event, pre- storm event, during-storm event or post- storm event):	Non-storm	Non-storm	Non-storm			
Number of days since last rain event greater than .25"						
Has there been a storm event since the last inspection?	No	No	No			
If yes, please provide storm start date, storm duration, and approx amount of						
Storm 1:						
Storm 2:						
Storm 3:						
Storm 4:						
Weather at the time of inspection (i.e. clear, overcast, cloudy, rain, sleet, fog, snow,	Clear	Clear, windy	Clear			
Temperature:	65	50	53			
Unusual Conditions (drought, severe storm):						
Have any discharges occurred since the last inspection report?	No	No	No			
If yes, please describe:						

Note: Inspections should only be conducted on days during work hours while RE or ARE is onsite. The EM should contact the RE to address any immediate corrective actions.

#### III. General Description of Construction Status

11/5/2024 - At the time of the Site visit, no work was occurring.

11/12/2024 - At the time of the Site visit, no work was occurring.

11/19/2024 - At the time of the Site visit, post for interpretive signs were being installed near the Morse Road parking lot.

IV. Status of Existing BMPs								
Control Measure (These are examples; list	Cleaning or Repair Needed (yes	Comments/Recommendations from the EM						
measures specific to the project)	no n/a)	Comments/Recommendations from the EW						
Perimeter Controls	Yes	Perimeter erosion and sedimentation control measures were installed at the commencement of the Project and are in varying conditions across the Site; however, they were generally observed to be degraded. Perimeter controls were generally in degraded condition along culverts, streams, and cattle crossings. New perimeter controls were added on 6/27/2024 at Stations 310+00 through 311+00 as requested. New erosion controls have been installed between the path and the crushed stone shoulders at Station 216+00 to 217+50. Areas that still require stabilization do not appear to be at risk for erosion due to overlying thatch.						
Inlet Protection Measures	No							
Stabilized Construction Entrances	No							
Stockpile Protections	No							
Dust Control	No							
Street Sweeping	Yes	Crushed stone was observed on the path throughout the Project in varying volumes.						
Dewatering Controls	No							
Construction Equipment and Material Storage	No							
Construction and Domestic Waste Storage and Collection	No							
Location of Sanitary Waste Facilities	No							
Washout Areas	No							
Fertilizers, Herbicides, and Landscape	N/A							
Stabilization of Exposed Soil		Varying degrees of stabilization are present within areas that were constructed/graded as part of the Project. Seed has been applied to multiple locations of exposed soil throughout the path. Erosion control blankets have been installed on the slope near Station 165+00 to 167+00 and Station 217+45.						
Overall Adherence to Environmental Permits	Yes	As noted in Action Items 41 and 42, it appears that work has been conducted beyond the limits of work approved under the Order of Conditions. These areas will require coordination amongst the Project Team to confirm if any restoration is required.						
	Note: Use station numbers, wetland ID or other means to determine locations of BMP's that need repairs.							

#### V. Compliance Table - Compliance Action Items

V. 1. Compliance Action Items Observed During the One Month Reporting Period Ending [November 30, 2024].

Current Open and Closed Compliance Action Items Observed During the Reporting Period Ending [June 30, 2024]. For those items within the most current two week period, color the Item in blue, as shown on lines 48-50 as an example. RED text indicates that the item is outstanding. Once item is resolved, place resolution date in 'Recommended Resolution/Resolution Date' column, convert to BLACK text, and move to the bottom of the Action Item list. Place resolution date on TOP of resolution action. Each Compliance Action Item is assigned a unique number only to be used to reference that item for the duration of the project. Separate but related Action Items will be labeled in an "Item Number-1 and Item Number-2" manner or similar. Completed action items can be removed once they have appeared in the Bi-Weekly Report to MassDEP

"<u>Urgent</u>" - Needs to be completed immediately, "<u>High</u>" - Needs to be completed within 7 days and has short-term potential to impact resource areas, anticipated weather, etc., "<u>Medium</u>" - Needs to be completed within 7 days and has short-term potential to impact resource areas

Ite	m Location/ Description	Observation Date	Resolution Due Date	Recommended Resolution / Resolution Date	Comments/Updates
6	Invasive vegetation including Japanese knotweed (Reynoutria japonica), bittersweet (Celastrus orbiculatus), bush honeysuckle (Lonicera spp.), burning bush (Euonymus alatus), purple loosestrife (Lythrum salicaria), glossy buckthorn (Frangula alnus) and garlic mustard (Alliaria petiolata) have been observed throughout the path.  Priority: High	10/22/2024	10/29/2024	Invasive Species should be removed by manual and/or chemical removal methods	10/29/2024 - Invasive species are present throughout the trail both within upland and Resource Areas. Populations of glossy buckthorn and purple loosestrife are present within the wetland replication area. 11/5/2024 - Observation remains. See update from 10/29/2024. 11/12/2024 - Observation remains. Invasive species are still present throughout the trail. Some invasives have been observed with no leaves due to winter die back. 11/19/2024 - Observation remains. Further invasive species managment will be required during the next growing season.
57	Japanese hops ( <i>Humulus japonicus</i> ) has been observed throughout the Project and requires removal  Priority: High	10/22/2024	10/29/2024	The Contractor should manage remaining Japanese hops by hand pulling and the application of herbicide.	10/22/2024 - This Action Item has been reopened due to observations of both dead and living Japanese hops in select locations along the Project. BETA and MassDOT will coordinate further with the Sudbury Conservation Agent to clarify the extents of remaining living vegetation as removal efforts progress.  10/29/2024 - Plants that were observed as alive along Route 117 during the last inspection were observed to be wilting due to winter die back.  11/5/2024 - Observation remains. See update from 10/29/2024.  11/12/2024 - See update from 10/29/2024.  11/19/2024 - Observation remains. See update from 10/29/2024. Management of Japanese hops should occur during the next growing season.
5	Stone was observed requiring removal from the swale on the east side of the trail at Station 172+00 to 173+00 Priority: High	7/29/2024	8/6/2024	Remove stone from the swale.	8/5/2024 - Observation remains. 8/7/2024 - Observation remains. 8/12/2024 - Observation remains. Material was observed to have migrated within the swale to Station 173+50. 8/16/2024 - Stone is still present within the swale. 8/20/2024 - Observation remains. Crushed stone has migrated further down the swale to Station 171+50. 8/27/2024 - Observation remains. Stone is still present within the swale. 9/3/2024 - Observation remains. 9/10/2024 - Observation remains. The contractor indicated that the stone within the swale would be hand removed. 9/23/2024 - Observation remains. 9/27/2024 - Observation remains. 10/24/2024 - Observation remains. It appears as though some stone has migrated further south down the swale. 10/4/2024 - Observation remains. Stone is still present within the swale. 10/8/2024 - Observation remains. 10/15/2024 - Observation remains. Stone is covered with vegetation in some areas. 10/22/2024 - Observation remains. 11/12/2024 - Observation remains. 11/12/2024 - Observation remains. 11/12/2024 - Observation remains. 11/12/2024 - Leaf litter has completely covered the stone in this location. The Contractor should indicate if stone has been removed from this location.

_				
	 Slope stabilization required due to condition of compost filter tubes at Station 265+50 and 273+00 <b>Priority: High</b>	6/7/2024	6/14/2024	6/14/2024 - Observation remains. 6/17/2024 - Observation remains. 6/24/2024 - Observation remains. 6/27/2024 - Observation remains. 7/8/2024 - Observation remains. 7/8/2024 - Observation remains. 7/15/2024 - This area could not be assessed due to paving operations ongoing during the inspection. 7/22/2024 - Observation remains. 7/29/2024 - Observation remains. 8/5/2024 - Observation remains. 8/5/2024 - Observation remains. 8/7/2024 - Regrowth of vegetation has been observed in this area. This item will remain open until the area is fully stabilized. 8/12/2024 - Observation remains. 8/16/2024 - Observation remains. 8/20/2024 - Application of the approved seed mixture is required at this location. 8/27/2024 - Observation remains. 9/3/2024 - Observation remains. 9/3/2024 - Observation remains. 9/10/2024 - Observation remains. 9/10/2024 - Observation remains. 9/23/2024 - Observation remains. The contractor indicated hydroseed will be applied here soon. 10/4/2024 - Observation remains. Hydroseed has not been applied to this area. 10/8/2024 - Observation remains. No germination has been observed. 10/2/2024 - Observation remains. No germination has been observed. 11/5/2024 - Observation remains. No germination has been observed. 11/5/2024 - Observation remains. Some germination has been observed but the area is not considered stabilized. 11/12/2024 - Observation remains. See previous update. 11/19/2024 - Observation remains. See previous update.
34	Sediment is eroding downhill from behind the cemented stone masonry wall at Station 217+45 <b>Priority: Low</b>	5/28/2024	6/4/2024	5/31/2024 - Observation remains. 6/7/2024 - Observation remains. 6/14/2024 - Observation remains. 6/14/2024 - Observation remains. 6/24/2024 - Observation remains. Grass was observed to be germinating at this location. Comment will remain open until stabilization is complete. 7/8/2024 - See previous update. 7/15/2024 - Additional hydroseed is required due to washouts. 7/22/2024 - Observation remains. 7/22/2024 - Observation remains. 8/5/2024 - Observation remains. 8/5/2024 - Observation remains. 8/5/2024 - Observation remains. 8/7/2024 - Regrowth of vegetation has been observed in this area. This item will remain open until the area is fully stabilized 8/12/2024 - Observation remains. 8/16/2024 - Observation remains. 8/16/2024 - Observation remains. 8/16/2024 - Observation remains. 8/16/2024 - Observation remains. 8/20/2024 - Application of the approved seed mixture is required at this location. 8/27/2024 - Observation remains. 8/20/2024 - Vegetation that is present in this location generally consists of lady's thumb smartweed ( <i>Persicaria maculoso</i> ), a non-native species. Removal of non-native species and application of the approved seed mixture is required at this location. 9/10/2024 - Observation remains. See previous update. 9/16/2024 - Observation remains. See update from 9/3/2024. 9/23/2024 - Observation remains. See update from 9/3/2024. 9/23/2024 - Observation remains. See update from 9/3/2024. 10/4/2024 - Observation remains. See update from 9/3/2024. 10/4/2024 - Observation remains. See update from 9/3/2024. 10/2/2024 - Obse

32	Soil and organic debris has been placed within the wetland between wetland flagging WF#23-119 and WF#23-118 at Station 224+00 Priority: High	5/21/2024	5/28/2024	Remove all material and provide stabilization of the area with the approved wetland seed mixture. Straw should also be placed for interim stabilization.	5/28/2024 - Observation remains. 5/31/2024 - Observation remains. 6/1/2024 - Observation remains. 6/14/2024 - Observation remains. 6/14/2024 - Observation remains. 6/14/2024 - Observation remains. 6/17/2024 - This area has been hydroseeded multiple times, but the debris should also be removed from the downgradient wetland. 6/24/2024 - Observation remains. 6/24/2024 - Observation remains. The area was hydroseeded again. 7/8/2024 - Observation remains. 6/27/2024 - Observation remains. 7/8/2024 - See previous update. 7/22/2024 - Observation remains. 8/5/2024 - Observation remains. 8/5/2024 - Observation remains. 8/7/2024 - Observation remains. 8/7/2024 - Observation remains. 8/7/2024 - Observation remains. 8/12/2024 - Observation remains. 8/16/2024 - Observation remains. 8/16/2024 - Observation remains. 8/20/2024 - Observation remains. 8/20/2024 - Observation remains. 8/20/2024 - Observation remains. 8/20/2024 - Observation remains. 9/3/2024 - Observation remains. 9/3/2024 - Observation remains. 9/3/2024 - Observation remains. 9/16/2024 - Observation remains. 9/16/2024 - Observation remains. Soils require stabilization at this location. 9/23/2024 - Observation remains. Soils require stabilization at this location. 9/23/2024 - Observation remains. Hydroseed has not been applied to this area. 10/8/2024 - Observation remains. Hydroseed has not been applied to this area. 10/29/2024 - Observation remains. Hydroseed has not been applied to this area. 10/29/2024 - Observation remains. Hydroseed has not been applied to this area. 10/29/2024 - Observation remains. Hydroseed has not been applied to this area. 10/29/2024 - Observation remains. Hydroseed has not been applied to this area. 10/29/2024 - Observation remains. Hydroseed has not been applied to this area. 10/29/2024 - Observation remains. Hydroseed has not been applied to this area. 11/5/2024 - Observation remains. Hydroseed has not been applied to this area. 11/5/2024 - Observation remains. Hydroseed has not been applied to this area. 11/5/2024 - Observation remai
----	----------------------------------------------------------------------------------------------------------------------------------------------	-----------	-----------	----------------------------------------------------------------------------------------------------------------------------------------------------------	--------------------------------------------------------------------------------------------------------------------------------------------------------------------------------------------------------------------------------------------------------------------------------------------------------------------------------------------------------------------------------------------------------------------------------------------------------------------------------------------------------------------------------------------------------------------------------------------------------------------------------------------------------------------------------------------------------------------------------------------------------------------------------------------------------------------------------------------------------------------------------------------------------------------------------------------------------------------------------------------------------------------------------------------------------------------------------------------------------------------------------------------------------------------------------------------------------------------------------------------------------------------------------------------------------------------------------------------------------------------------------------------------------------------------------------------------------------------------------------------------------------------------------------------------------------------------------------------------------------------------------------------------------------------------------------------------------------------------------------------------------------------------------------------------------------------------------------------------------------------------------------------------------------------------------------------------------------------------------------------------------------------------------------------------------------------------------------------------------------------------------

6	Exposed sediment slope at Station 172+00 to 175+00 Priority: High	5/8/2024	5/15/2024	Install temporary sediment controls along the slope such as jute netting and/or straw following the application of seed.	5/16/2024 - Observation remains. 5/21/2024 - Partial germination was observed. 5/31/2024 - See previous update. 6/17/2024 - Unservation remains. 6/17/2024 - Observation remains. 6/17/2024 - Observation remains. 6/17/2024 - Observation remains. 6/17/2024 - Observation remains. 6/21/2024 - The area has been regraded and loam has been spread. New trees have been planted upgradient of the swale. Stabilization is still required. 7/18/2024 - The area has been installed over the applied seed, and the area will be monitored for germination. 7/15/2024 - See previous update. 7/22/2024 - Observation remains. 8/5/2024 - Observation remains. 8/1/2024 - Observation remains. 8/20/2024 - Observation remains. See 9/3/2024 update. 9/23/2024 - Observation remains. See yedate from 10/4/2024. 10/4/2024 - Hydroseed has been applied to this area; the hydroseed was observed to have been applied over the erosion control blanket that is located in this area. Once vegetation has sufficiently stabilized this area the item will be closed. The contractor should provide the tag from the seed mix that was used to the Conservation Commission to ensure that the required native seed mix was used per the design plans. 10/8/2024 - Observation remains. See update from 10/4/2024. 10/29/
---	-------------------------------------------------------------------	----------	-----------	--------------------------------------------------------------------------------------------------------------------------	--------------------------------------------------------------------------------------------------------------------------------------------------------------------------------------------------------------------------------------------------------------------------------------------------------------------------------------------------------------------------------------------------------------------------------------------------------------------------------------------------------------------------------------------------------------------------------------------------------------------------------------------------------------------------------------------------------------------------------------------------------------------------------------------------------------------------------------------------------------------------------------------------------------------------------------------------------------------------------------------------------------------------------------------------------------------------------------------------------------------------------------------------------------------------------------------------------------------------------------------------------------------------------------------------------------------------------------------------------------------------------------------------------------------------------------------------------------------------------------------------------------------------------------------------------------------------------------------------------------------------------------------------------------------------------------------------------------------------------------------------------------------------------------------------------------------------------------------------------------------------------------------------------------------------------------------------------------------------------------------------------------------------------------------------------------------------------------------------------------------------------

43	Overtopped compost filter tubes and exposed soils beyond the limits of work at Station 105+00 Priority: High	6/7/2024	6/14/2024	Stabilize the area with the approved seed mixture and provide interim stabilization such as straw mulch.	6/14/2024 - Observation remains. 6/17/2024 - Observation remains. 6/24/2024 - Observation remains. 6/24/2024 - Observation remains. 7/8/2024 - Observation remains. 7/8/2024 - Observation remains. 7/15/2024 - Observation remains. 7/22/2024 - Observation remains. 7/22/2024 - Observation remains. 8/5/2024 - Observation remains. 8/5/2024 - Observation remains. 8/7/2024 - Observation remains. 8/7/2024 - Observation remains. 8/12/2024 - Observation remains. 8/12/2024 - Observation remains. 8/12/2024 - Observation remains. 8/20/2024 - Observation remains. 8/20/2024 - Observation remains. 9/3/2024 - Observation remains. 9/3/2024 - Observation remains. 9/3/2024 - Observation remains. 9/10/2024 - Observation remains. 9/10/2024 - Observation remains. 9/23/2024 - Observation remains. 9/23/2024 - Observation remains. 9/23/2024 - Observation remains. 9/23/2024 - Observation remains. 10/4/2024 - Observation remains. 10/4/2024 - Observation remains. 10/8/2024 - Observation remains. 10/8/2024 - Observation remains. Germination has not been observed. 10/15/2024 - Observation remains. Germination has not been observed. 10/22/2024 - Observation remains. Some germination has been observed but the area is not considered stabilized. 10/29/2024 - Observation remains. Some germination has been observed but the area is not considered stabilized. 11/15/2024 - Observation remains. Some germination has been observed but the area is not considered stabilized. 11/12/2024 - Observation remains. Some germination has been observed but the area is not considered stabilized. 11/12/2024 - Observation remains. Some germination has been observed but the area is not considered stabilized. 11/12/2024 - Observation remains. Some germination has been observed but the area is not considered stabilized. 11/12/2024 - Observation remains. Some germination has been observed but the area is not considered stabilized. 11/12/2024 - Observation remains. Seed has stabilized the area.
----	--------------------------------------------------------------------------------------------------------------	----------	-----------	----------------------------------------------------------------------------------------------------------	-----------------------------------------------------------------------------------------------------------------------------------------------------------------------------------------------------------------------------------------------------------------------------------------------------------------------------------------------------------------------------------------------------------------------------------------------------------------------------------------------------------------------------------------------------------------------------------------------------------------------------------------------------------------------------------------------------------------------------------------------------------------------------------------------------------------------------------------------------------------------------------------------------------------------------------------------------------------------------------------------------------------------------------------------------------------------------------------------------------------------------------------------------------------------------------------------------------------------------------------------------------------------------------------------------------------------------------------------------------------------------------------------------------------------------------------------------------------------------------------------------------------------------------------------------------------------------------------------------------------------------------------------------------------------------------------------------------------------------------------------------------------------------------------------------------------------------------------------------------------------------------------------------------------------------------------------------------------------------------------------------------------------------------------------

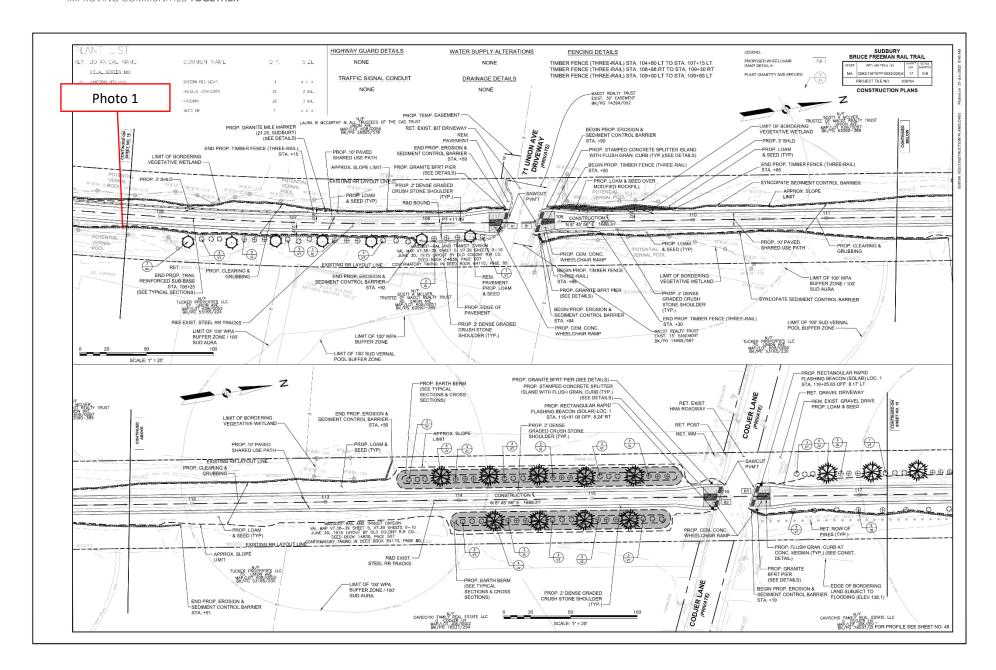
44	Slopes require stabilization / additional seed due to lack of compost filter tubes at 105+00 and 106+00 Priority: High	6/7/2024	6/14/2024 Resolved: 11/12/2024	Stabilize the slope with the approved seed mixture and provide interim stabilization such as straw mulch.	6/14/2024 - Observation remains. 6/17/2024 - Observation remains. 6/24/2024 - Observation remains. 6/27/2024 - Observation remains. 6/27/2024 - Observation remains. 7/8/2024 - Observation remains. 7/15/2024 - Observation remains. 7/22/2024 - Observation remains. 7/22/2024 - Observation remains. 7/29/2024 - Regrowth of vegetation has been observed in this area. This item will remain open until the area is fully stabilized. 8/5/2024 - Observation remains. 8/7/2024 - Observation remains. 8/7/2024 - Observation remains. 8/7/2024 - Observation remains. 8/16/2024 - Observation remains. 8/20/2024 - Observation remains. 8/20/2024 - Application of the approved seed mixture is required at this location. 8/27/2024 - Vegetation has partially stabilized this area; however, seed should be applied. 9/3/2024 - Observation remains. 9/10/2024 - Observation remains. 9/10/2024 - Observation remains. 9/10/2024 - Observation remains. 9/23/2024 - Observation remains. 9/23/2024 - Observation remains. 9/23/2024 - Observation remains. 10/2024 - Observation remains. The contractor reached out and indicated this area was hydroseeded after the inspection occurred. 10/2/2024 - Observation remains. Germination has not been observed. 10/2/2024 - Observation remains. Germination has not been observed. 10/2/2024 - Observation remains. Some germination has been observed but the area is not considered stabilized. 10/2/2024 - Observation remains. Some germination has been observed but the area is not considered stabilized. 10/2/2024 - Observation remains. Some germination has been observed but the area is not considered stabilized.
60	Multiple piles of wood shavings were observed along the trail shoulders. In some locations, wood shavings are located directly adjacent to Resource Areas.  Priority: High	10/4/2024	10/11/2024 Resolved: 11/12/2024	Remove wood shavings from the shoulders.	10/8/2024 - Observation remains. Wood shaving that are in the pile at Station 311+00 were observed as migrating down into the adjacent Resource Areas and require removal.  10/15/2024 - Observation remains. Piles of wood shavings are present in multiple locations throughout the trail and wood shavings are present within the Resource Area adjacent to Station 311+00.  10/22/2024 - Observation remains. See previous update.  10/29/2024 - Observation remains. See update from 10/15/2024.  11/5/2024 - It appears as though the pile of wood shavings has beem partially removed.

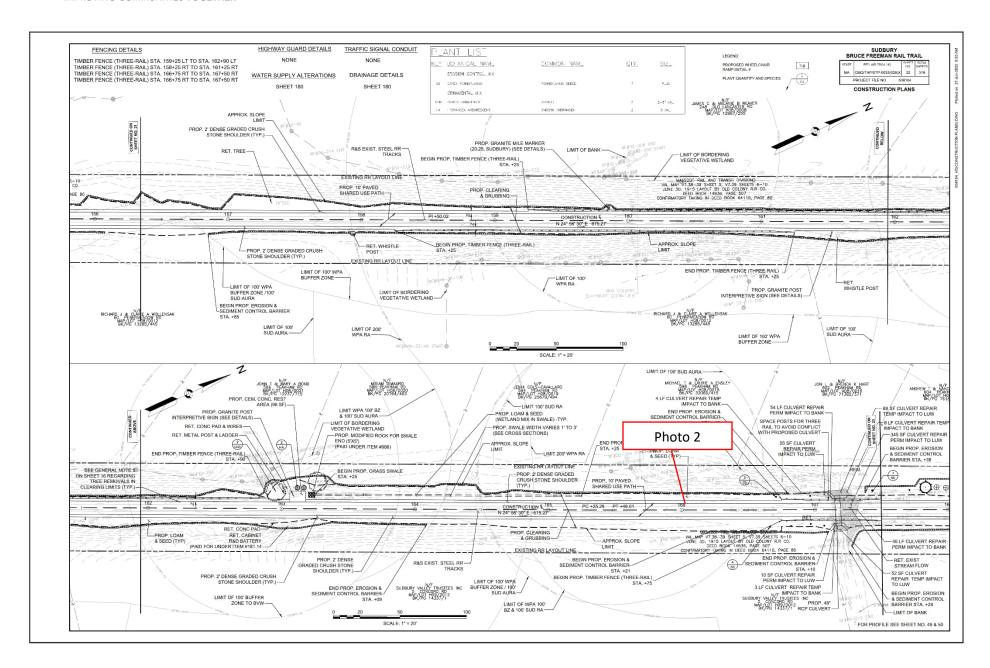
	Typically, these items require coordination with MassDEP. If so, remove once approval is obtained from MassDEP								
Item	Location/ Description	Observation Date	Resolution Due Date	Recommended/Discussed Resolution	Comments/Updates				
59	Multiple locations of exposed soils along the Project corridor require stabilization <b>Priority: High</b>	9/3/2024	9/10/2024	The contactor should apply the approved seed mixture to areas of exposed soils and place straw.	9/3/2024 - Herbicide application caused multiple areas along the path to be no longer stabilized. If thatch is present in these locations the thatch should be removed before seeding occurs. A location near Station 320+50 has been cleared outside of the limit of work and requires stabilization. Other areas along the path where seed did not germinate should be reseeded with the approved seed mix and straw should be placed on the areas of exposed soil. 9/10/2024 - Observation remains, see previous update. A few locations along the trail have been hydroseeded but a majority of the locations of exposed soil require seed and stabilization. 9/16/2024 - Observation remains. The contactor indicated areas of bare soil will be hydroseeded. 9/23/2024 - Observation remains. It does not appear as though any hydroseeding has been done since the last inspection. Areas throughout the trail require removal of thatch and application of seed for stabilization. 9/27/2024 - Observation remains. The contractor reached out and indicated all areas of exposed soils south of Hudson Road were hydroseeded after the inspection occurred.  10/4/2024 - All areas south of Hudson Road were not seeded using hydroseed; hydroseed was applied in a few locations, but there are still large areas of exposed soil both south and north of Hudson Road that require seeding. Thatch was not removed in any areas before hydroseed was applied. The contractor should provide the tag from the seed mix that was used to the Conservation Commission to ensure that the required native seed mix was used per the design plans. Once vegetation has sufficiently stabilized, this item will be closed.  10/8/2024 - Observation remains. See update from 10/4/2024. No additional hydroseed has been applied since the last inspection.  10/15/2024 - Observation remains. See update from 10/4/2024. No additional hydroseed has been applied since the last inspection. Some germination has been observed in a reas where hydroseed was applied.  10/29/2024 - Observation remains. See update from				

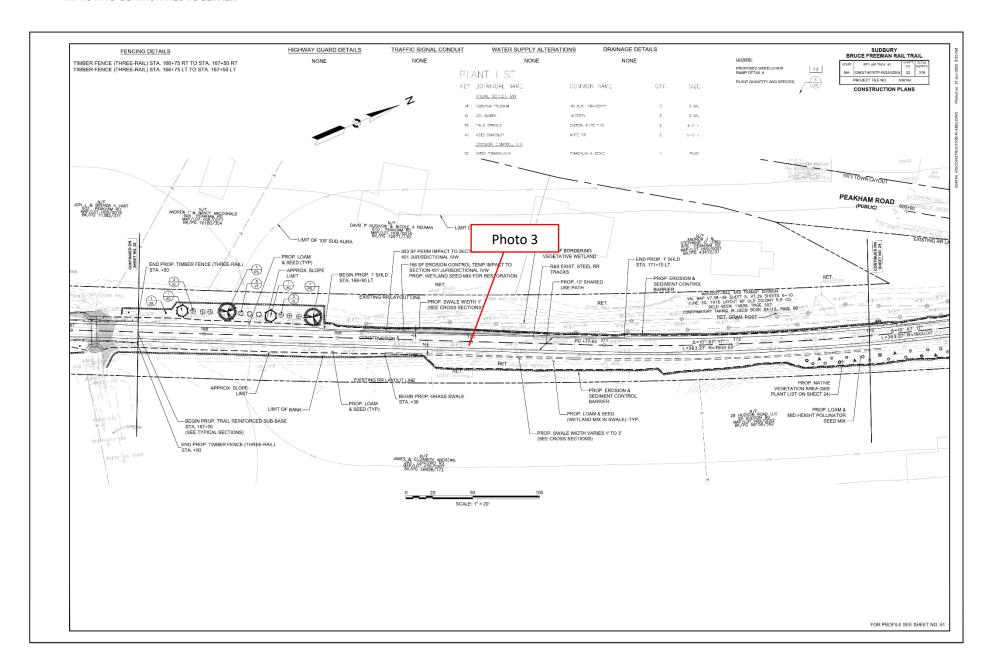
Crushed stone used for the dense gracrush stone shoulders has been obse migrating both onto the path, off the the path, and into the adjacent Reso Areas throughout the Project Priority: High	rved as esides of 8/7/2024	8/14/2024	Remove all crushed stone from Resource Areas and develop a plan to cease discharges of stone.	8/12/2024 - Crushed stone is still present in varying amounts throughout the path and on the sides of the path. 8/16/2024 - Observation remains. 8/20/2024 - Crushed stone has been removed from some adjacent resource areas but is still observed as migrating onto and off of the path in multiple locations throughout the Project. 8/27/2024 - Crushed stone has been observed as migrating from the shoulders throughout the path. 9/3/2024 - Crushed stone was observed as migrating both onto the path and off the side of the path in multiple locations. Stone was observed to have discharged to the cattle crossing at Station 190+50 and within the streambed at Station 215+00 to 216+00. Crushed stone was observed to have been placed on the root system of a fallen tree at Station 310+00 near Bank flag #BF4-108.  9/10/2024 - Observation remains. Crushed stone is still present within the cattle crossing, the streambed, and on the root system of the fallen tree. Crushed stone continues to migrate on to and off of the path. 9/16/2024 - Observation remains. The contractor indicated the locations where crushed stone has migrated off the path will be hand removed and crushed stone will be swept off the path prior to the opening of the trail. 9/23/2024 - Observation remains. It does not appear as though crushed stone that has migrated onto or off of the path has been removed in any location along the Project. More crushed stone has migrated onto the path throughout significant portions of the path.  9/27/2024 - Observation remains. Crushed stone is still located on the side of the path and on the path in varying amounts.  10/4/2024 - Crushed stone has been removed from multiple locations along the trail but was still observed on and on the sides of the trail in several locations.  10/8/2024 - Observation remains. Crushed stone is still present in multiple locations on and off the sides of the path. 10/15/2024 - Observation remains. Crushed stone is still present in multiple locations on and off the sides of the path. 10/29/2024 - Obser
------------------------------------------------------------------------------------------------------------------------------------------------------------------------------------------------	----------------------------	-----------	-----------------------------------------------------------------------------------------------------	--------------------------------------------------------------------------------------------------------------------------------------------------------------------------------------------------------------------------------------------------------------------------------------------------------------------------------------------------------------------------------------------------------------------------------------------------------------------------------------------------------------------------------------------------------------------------------------------------------------------------------------------------------------------------------------------------------------------------------------------------------------------------------------------------------------------------------------------------------------------------------------------------------------------------------------------------------------------------------------------------------------------------------------------------------------------------------------------------------------------------------------------------------------------------------------------------------------------------------------------------------------------------------------------------------------------------------------------------------------------------------------------------------------------------------------------------------------------------------------------------------------------------------------------------------------------------------------------------------------------------------------------------------------------------------------------------------------------------------------------------------------------------------------------------------------------------------------------------------------------------------------------------------------------------------------------------------------------------------------------------------------------------------------------------------------------------------------------------------------------------------

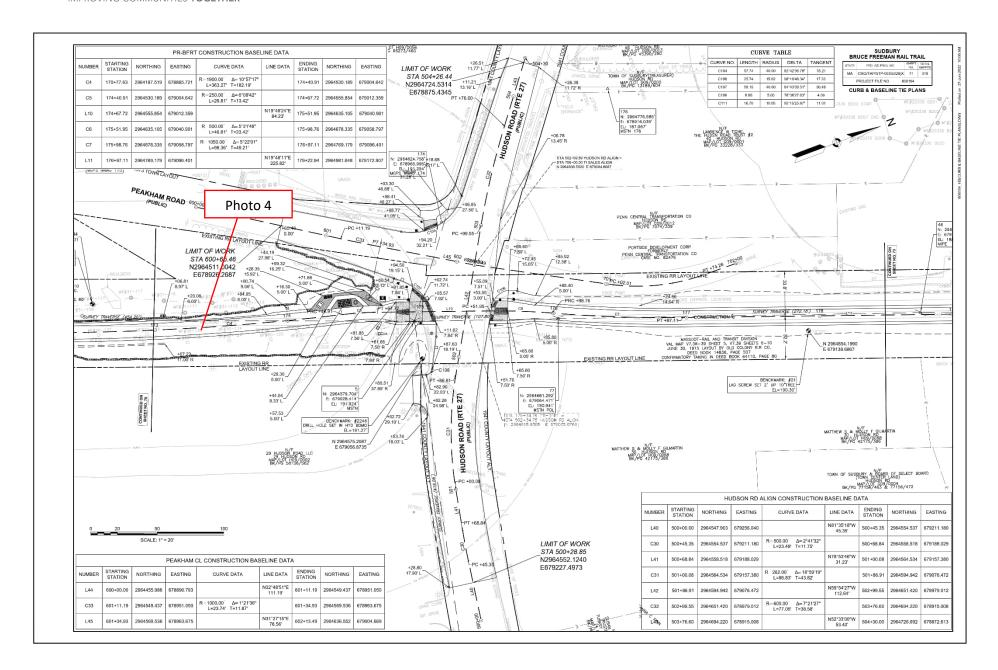
Riprap slope extends beyond limits along the WF1 Series wetland near to 107 Priority: High		6/4/2024	The Contractor should confirm if this work was permitted by the Conservation Commission, as it does not appear to be a part of the approved plans/impacts. MassDOT should be consulted on next steps regarding notification and potential restoration.	5/31/2024 - Observation remains. 6/7/2024 - Observation remains. 6/14/2024 - Ripray slope has been altered and active construction is repairing the area. 6/14/2024 - Buring this inspection, additional work in support of the repair/potential replacement of an underlying pipe has was ongoing. It is recommended that the contractor confirm that they have coordinated with the Conservation Commission for this work and provide a restoration plan for the area once work is complete. 6/24/2024 - During this inspection, BeTA was informed that the existing cast iron pipe was replaced with a new concrete 12-inch reinforced concrete pipe. It appears that riprap was replaced along the side slopes to mirror conditions observed prior to this inspection. 6/27/2024 - During this inspection, the area was observed to have been rolled and prepared for paving. Hydroseed was applied and plantings were installed. 7/8/2024 - Germination was observed and the area will be monitored for stabilization. See previous updates regarding Conservation Commission coordination. 7/15/2024 - This area could not be assessed due to paving operations ongoing during the inspection. 7/29/2024 - Observation remains. 8/5/2024 - Observation remains. 8/7/2024 - Observation remains. 8/7/2024 - Observation remains. 8/12/2024 - Observation remains. 8/12/2024 - Observation remains. 8/20/2024 - Observation remains. 9/32/2024 - Observation remains. 10/8/2024 - Observation remains. 10/8/2024 - Observation remains. 10/16/2024 - Observatio
--------------------------------------------------------------------------------------------	--	----------	--------------------------------------------------------------------------------------------------------------------------------------------------------------------------------------------------------------------------------------------------------	--------------------------------------------------------------------------------------------------------------------------------------------------------------------------------------------------------------------------------------------------------------------------------------------------------------------------------------------------------------------------------------------------------------------------------------------------------------------------------------------------------------------------------------------------------------------------------------------------------------------------------------------------------------------------------------------------------------------------------------------------------------------------------------------------------------------------------------------------------------------------------------------------------------------------------------------------------------------------------------------------------------------------------------------------------------------------------------------------------------------------------------------------------------------------------------------------------------------------------------------------------------------------------------------------------------------------------------------------------------------------------------------------------------------------------------------------------------------------------------------------------------------------------------------------------------------------------------------------------------------------------------------------------------------------------------------------------------------------------------------------------------------------------------------------------------------------------------------------------------------------------------------------------------------------------------------------------------------------------------------------------------------------------------------------------------------------------------------------------------------------------

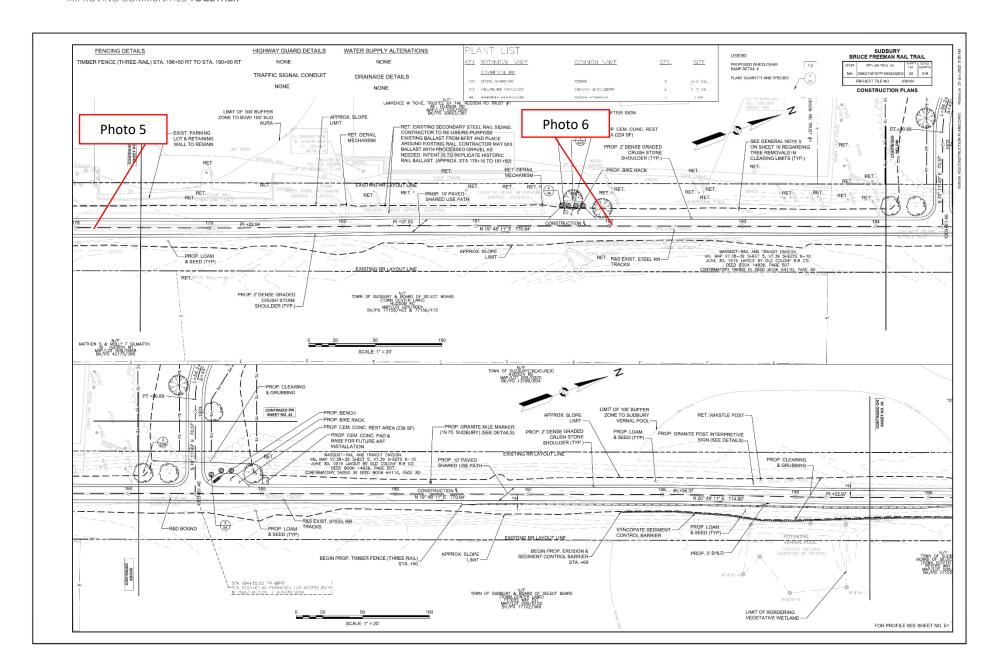
41	Stream Bank has been regraded beyond the limit of work at Station 216+00 Priority: High	5/28/2024	6/4/2024	The Contractor should confirm if this work was permitted by the Conservation Commission, as it does not appear to be a part of the approved plans/impacts. MassDOT should be consulted on next steps regarding notification and potential restoration.	5/31/2024 - Observation remains. 6/7/2024 - Observation remains. 6/14/2024 - Observation remains. 6/14/2024 - Observation remains. 6/24/2024 - Observation remains. 6/24/2024 - Observation remains. 6/24/2024 - Observation remains. 6/24/2024 - Observation remains. 6/27/2024 - Observation remains. 7/15/2024 - This area could not be assessed due to paving operations ongoing during the inspection. 7/12/2024 - Crushed stone and sediment continue to be discharged to the stream between Stations 215+00 and 217+00 due to overtopped and undermined compost filter tubes. 7/29/2024 - Observation remains. 8/5/2024 - Observation remains. 8/12/2024 - Observation remains. 8/12/2024 - Observation remains. 8/12/2024 - Observation remains. 8/12/2024 - Observation remains. 8/20/2024 - Observation remains. 8/20/2024 - Observation remains. 9/20/2024 - Observation remains. 9/3/2024 - Observation remains. 9/23/2024 - Observation remains. 9/23/2024 - Observation remains. 9/23/2024 - Observation remains. 9/24/2024 - Observation remains. 10/4/2024 - Observation remains. 10/4/2024 - Observation remains. 10/12/2024 - Observation remains. 10/12/2024 - Observation remains. 10/15/2024 - Observation remains. 10/16/2024 - Observation remains. Stone is still present within the streambed at this location. 10/29/2024 - Observation remains. Stone is still present within the streambed at this location. 10/29/2024 - Observation remains. The streambed in this location is covered with stone and is no longer visible near Station 215+00. Stone is still present within the streambed at this location. 11/12/2024 - Observation remains. The streambed in this location is covered with leaf litter. See previous update. 11/19/2024 - Observation remains. The streambed in this
VI. Agency Submittals (Note: only filled out for monthly report)					
Submittal Date S		Date Submitted	Description	Status	
VII. Attachments (#3 only attached with monthly report)					
1. Field Sketch					
2. Photographic Documentation					
3. 3 Week Look ahead schedule					

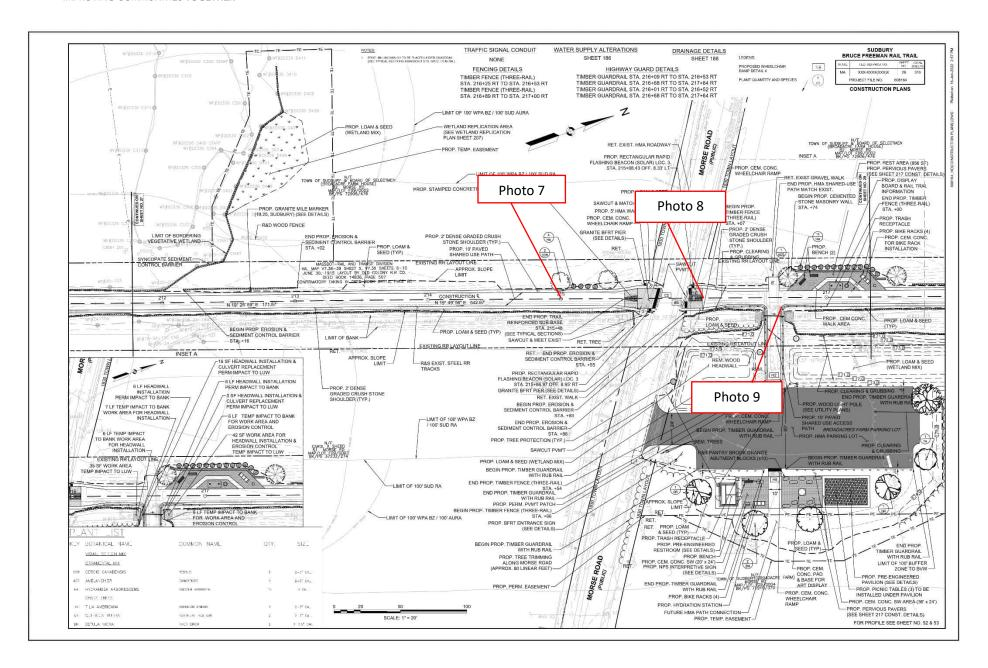


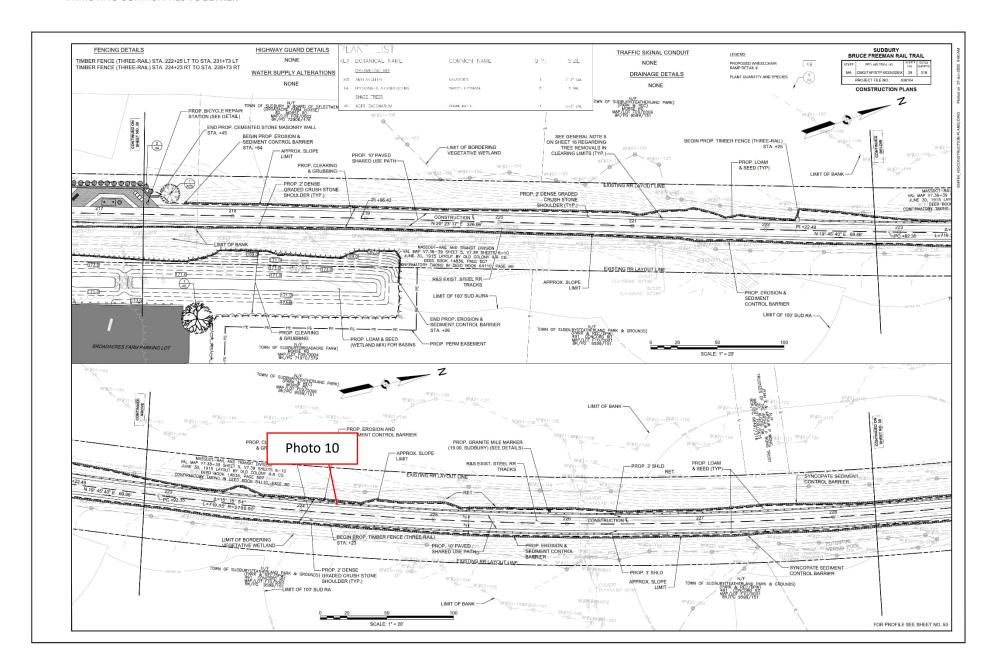


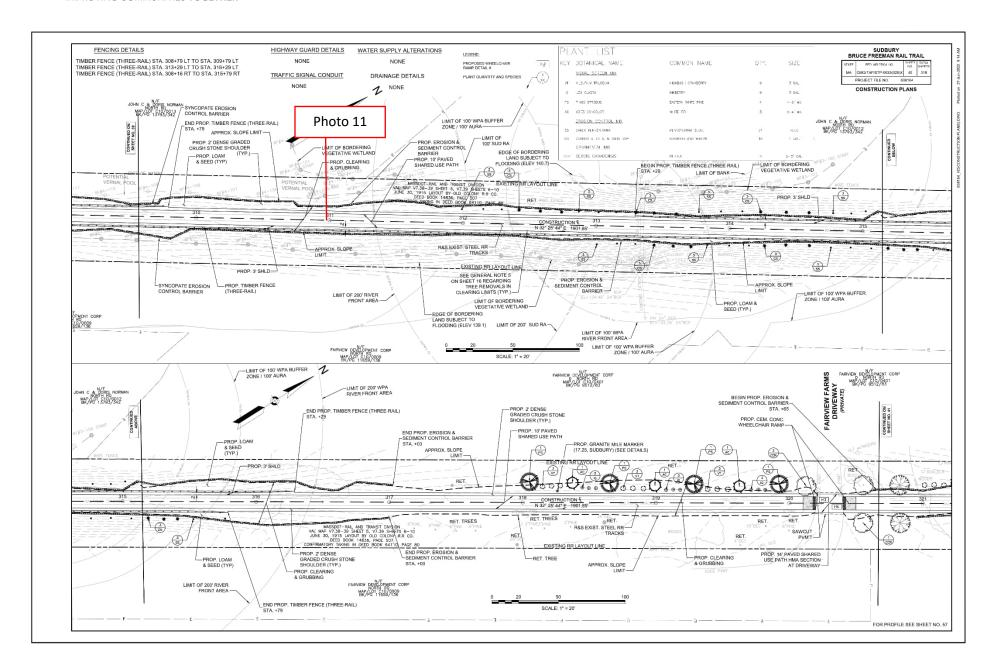




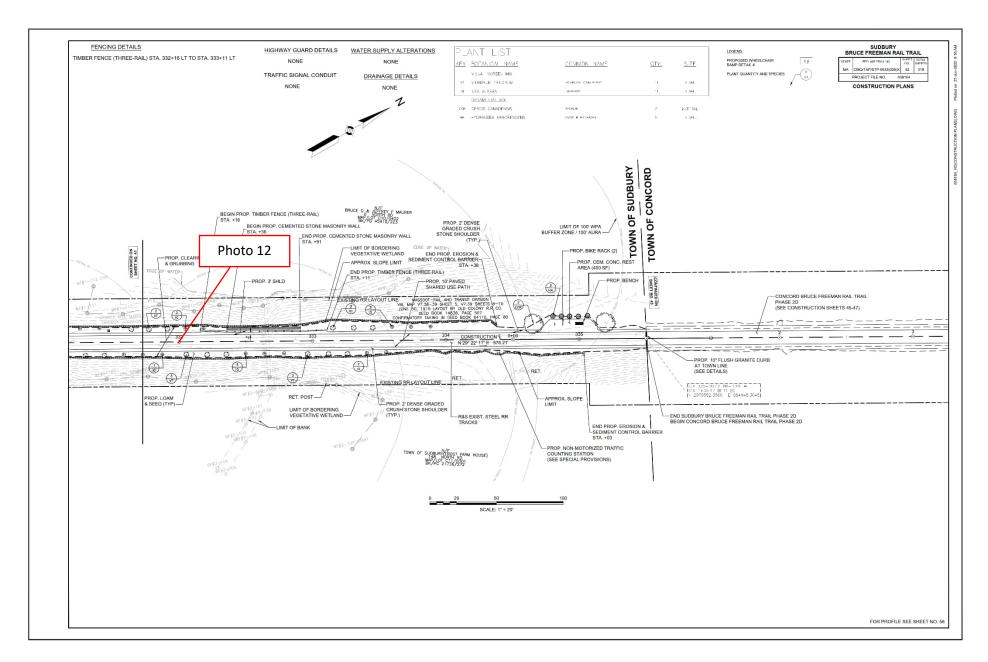














Site Location Bruce Freeman Rail Trail Right-of-Way

**BETA Project No.** 24.10326.23

**Photo Date: No. 1** 11/19

11/19/2024

Direction Photo Taken:

Toward the Northeast

#### **Description:**

View of the overtopped compost filter tube beyond the limits of work at Station 105+00 per Compliance Action Item 43.



Photo Date: 11/19/2024

Direction Photo Taken:

Toward the North

### Description:

View of a location at Station 166+00 that is no longer stabilized due to herbicide application per Long Term Compliance Action Item 59.





**Site Location** 

Bruce Freeman Rail Trail Right-of-Way

**BETA Project No.** 24.10326.23

Photo No. 3

Date:

11/19/2024

**Direction Photo** Taken:

Toward the North

#### **Description:**

View of an erosion control blanket and seed that were installed at Station 170+00 with no new germination.



Photo No. 4

Date:

11/19/2024

**Direction Photo** Taken:

Toward the Northeast

#### **Description:**

View of hydroseed with some germination along slopes at Station 172+00 to 175+00 per Compliance Action Item 6.





Site Location Bruce Freeman Rail Trail Right-of-Way

**BETA Project No.** 24.10326.23

**Photo Date: No. 5** 11/19

11/19/2024

Direction Photo Taken:

Toward the Northwest

### **Description:**

View of another location of exposed soil due to herbicide application at Station 178+50 per Compliance Action Item 59.



Photo No. 6 **Date:** 11/19/2024

Direction Photo Taken:

Toward the West

#### **Description:**

View of a location where hydroseed was recently placed at Station 182+00 per Long Term Compliance Action Item 59.





Site Location

Bruce Freeman Rail Trail Right-of-Way

**BETA Project No.** 24.10326.23

Photo No. 7 Date:

11/19/2024

Direction Photo Taken:

Toward the North

#### **Description:**

View of crushed stone within the streambed at Station 215+00 per Long Term Compliance Action Item 58.



Photo No. 8 **Date:** 11/19/2024

Direction Photo Taken:

Toward the North

#### **Description:**

View of crushed stone within the streambed and the location where the stream bank has been regraded beyond the limits of work at Station 216+00 per Long Term Compliance Action Item 41.





Site Location Bruce Freeman Rail Trail Right-of-Way

**BETA Project No.** 24.10326.23

Photo No. 9

Date:

11/19/2024

Direction Photo Taken:

Toward the Northwest

### Description:

View of the installation of interpretive signposts at the Morse Road parking lot near Station 216+75.



Photo

Date:

**No. 10** 11/19/2024

Direction Photo Taken:

Toward the Northeast

### Description:

View of the recently place hydroseed at Station 224+00 per Compliance Action Item 59.





**Site Location** 

Bruce Freeman Rail Trail Right-of-Way

**BETA Project No.** 24.10326.23

Photo I No. 11

Date:

11/19/2024

Direction Photo Taken:

Toward the Northwest

#### **Description:**

View of recently placed loam that requires stabilization at Station 311+00 per Long Term Compliance Action Item 59.



Photo

Date:

**No. 12** 11/19/2024

Direction Photo Taken:

Toward the North

#### **Description:**

View of the riprap slope that extends beyond the limit of work along the WF1 Series wetland at Station 332+00 per Long Term Compliance Action Item 42.

