

NOTICE OF PUBLIC MEETING SUDBURY CONSERVATION COMMISSION

The Sudbury Conservation Commission will hold a public meeting to review the Request for Determination of Applicability filing, under the State Act and local Wetland Bylaw, to replace and extend a boardwalk within the Wetland Resource Area at the Memorial Forest (0 Dutton Road, Parcel J03-0001), in Sudbury, MA. Walker Fryling, applicant. The hearing will be held on Monday, May 10, 2021 at 6:45 pm, via remote participation.

Copies of the application may be reviewed on the Conservation Department web page at: https://sudbury.ma.us/conservationcommission/meeting/conservation-commission-meeting-monday-may-10-2021/

Please contact the Conservation Office with any questions at 978-440-5470.

SUDBURY CONSERVATION COMMISSION April 27, 2021

Project Description and Benefit

Briefly describe your project

My project is to replace an existing boardwalk in The Memorial Forest located off Dutton Road in Sudbury near the Women's Federation. (See picture 1) It is connected to a bridge over Hop Brook.

The existing boardwalk has 11 sections, each roughly 8 feet long, totaling 88 feet. (See picture 5)

The boardwalk witll be completely removed and replaced with the new one.

The new boardwalk will follow the footprint of the existing boardwalk, and also have 11 sections that are each 8 feet long.

One end will be bolted to the existing bridge that it comes off of.

Each unit will be built square, and wedges will be bolted to the end boards to make the 3 changes in direction.

The units will rest ontop of concrete blocks and each section will an anchored by 1 ground auger anker. (See picture 7 and 8)

The recipiant would like to extend the new boardwalk by up to 6 sections. (See picture 6)

We are committing to replacing the existing 11 sections, but would concider building more if funding allows.

SVT may have funds availble.

As for installation, we also commit to helping install the 11 replacement sections.

We have confirmation from the recient that they can help provide volenteers for installation.

Scouts can participate in the construction of the units offsite and possibly the installation.

The boardwalk does not need to be handicap accessible.

The boardwalk is 12.75" off the ground so no railing is neccesary.

We aim to make the transition from the bridge to the boardwalk flush.

Include images on an additional document.

Tell how your project will be helpful to the beneficiary. Why is it needed?

The new boardwalk will benefit SVT and all who use it.

The current one is old and sags in the middle.

It is narrow and hard for both people and dogs to walk on.

This leads to dogs walking on the surrounding enviorment instead of the boardwalk, causing damaging.

The new boardwalk would be sturdier, wider, and easier to walk on. (Wider than the two planks not the supports)

When do you plan to begin carrying out your project?

Building units ASAP, Installation in July of 2021

When do you think your project will be completed?

July 2021



Massachusetts Department of Environmental Protection Bureau of Resource Protection - Wetlands

Sudbury City/Town

WPA Form 1- Request for Determination of Applicability Massachusetts Wetlands Protection Act M.G.L. c. 131, §40

A. General Information

Important: When filling out 1. forms on the computer, use only the tab key to move your cursor - do not use the return key.





2.

Sudbury Valley Trustees	dstimson@s	svtweb.org	
Name	E-Mail Address		
18 Wolbach Road			
Mailing Address			
Sudbury	MA	01776	
City/Town	State	Zip Code	
978 443 5588			
Phone Number	Fax Number (if	Fax Number (if applicable)	
Representative (if any):			
Representative (if any): Walker Fryling Firm	The fact throbasists in the same of the sa	in the conf	
Walker Fryling Firm	walker frylin	a@amail.com	
Walker Fryling	walker.frylin E-Mail Address	g@gmail.com	
Walker Fryling Firm Walker Fryling			
Walker Fryling Firm Walker Fryling Contact Name			
Walker Fryling Firm Walker Fryling Contact Name 61 Dutton Road	E-Mail Address		
Walker Fryling Firm Walker Fryling Contact Name 61 Dutton Road Mailing Address		5	
Walker Fryling Firm Walker Fryling Contact Name 61 Dutton Road Mailing Address Sudbury	E-Mail Address	01776	

В.	De	eterminations
1.	l re	quest the Conservation Commission make the following determination(s). Check any that apply: Conservation Commission
		a. whether the area depicted on plan(s) and/or map(s) referenced below is an area subject to jurisdiction of the Wetlands Protection Act.
		b. whether the boundaries of resource area(s) depicted on plan(s) and/or map(s) referenced below are accurately delineated.
		c. whether the work depicted on plan(s) referenced below is subject to the Wetlands Protection Act.
		d. whether the area and/or work depicted on plan(s) referenced below is subject to the jurisdiction of any municipal wetlands ordinance or bylaw of:
		Sudbury Name of Municipality
		e. whether the following scope of alternatives is adequate for work in the Riverfront Area as depicted on referenced plan(s).



Massachusetts Department of Environmental Protection Bureau of Resource Protection - Wetlands

Sudbury City/Town

WPA Form 1- Request for Determination of Applicability Massachusetts Wetlands Protection Act M.G.L. c. 131, §40

1.	Project Description a. Project Location (use maps and plans to identify	the location of the area subject to this required	aat):
	Dutton Road		351).
	Street Address	Sudbury City/Town	
	J03	0001	
	Assessors Map/Plat Number	Parcel/Lot Number	
	 Area Description (use additional paper, if necess 	ary):	
	often step off the boardwalk and walk next to it due to two 8 inch planks running side by side along the 88 ft the vegetation on either side of the boardwalk, causir boardwalk ends, the trail is compacted and without vertically and people walk on the surrounding woods are	oot boardwalk. These people and dogs walking damage to the vegetation. Where the egetation. With rain, however, the trail beco	on
	c. Plan and/or Map Reference(s):		
	SVT Memorial Forest Trail Map (See Photo 1 of attack	ched) April 2021	
	Title	Date	1 75
	Current Conditions (See Photos 2-6 of attached)	April 2021	
	Title 7-9	Date	
	Construction Details and Plan (see Photos as of atta		
		Date	
2.	a. Work Description (use additional paper and/or pro-	ovide plan(s) of work, if necessary):	
Val cur cor	For my Eagle Project, I am proposing to replace the officionally decked boardwalk with more space to walk of und 40 feet to keep people on the trail. Some portion of ley Trustees, outside of my Eagle Project. My boardwarent boardwalk. It will rest on concrete blocks, which subsists of a box with three longitudinal stringers and deck the ground periodically with auger ankers. Each section	on. We will additionally extend the boardwall of this extension may be completed by Sudl alk will be the same width as the bases of the ground. The structurking on top. The new boardwalk will be secu	oury ne e will

There will be no storage of any materials or sections on site. I don't expect to be doing any cutting on site. If any drilling is neccesary on site, we will lay a tarp underneath to collect debris. See the attatched Project Description, which includes a location map, photos of existing conditions and a prototype bridge

section, and detailed construction plans for my proposed boardwalk.



Massachusetts Department of Environmental Protection

Bureau of Resource Protection - Wetlands

Sudbury City/Town

WPA Form 1- Request for Determination of Applicability

Massachusetts Wetlands Protection Act M.G.L. c. 131, §40

C. Project Description (cont.)

b. Identify provisions of the Wetlands Protection Act or regulations which may exempt the applicant from having to file a Notice of Intent for all or part of the described work (use additional paper, if necessary).

(j) The construction and maintenance of catwalks, footbridges, wharves, docks, piers, boathouses, boat shelters, duck blinds, skeet and trap shooting decks and observation decks; provided, however, that such structures are constructed on pilings or posts so as to permit the reasonably unobstructed flowage of water and adequate light to maintain vegetation.

3.	a. Riv	If this application is a Request for Determination of Scope of Alternatives for work in the erfront Area, indicate the one classification below that best describes the project.
		Single family house on a lot recorded on or before 8/1/96
		Single family house on a lot recorded after 8/1/96
		Expansion of an existing structure on a lot recorded after 8/1/96
		Project, other than a single-family house or public project, where the applicant owned the lot before 8/7/96
		New agriculture or aquaculture project
		Public project where funds were appropriated prior to 8/7/96
		Project on a lot shown on an approved, definitive subdivision plan where there is a recorded deed restriction limiting total alteration of the Riverfront Area for the entire subdivision
		Residential subdivision; institutional, industrial, or commercial project
		Municipal project
		District, county, state, or federal government project
		Project required to evaluate off-site alternatives in more than one municipality in an Environmental Impact Report under MEPA or in an alternatives analysis pursuant to an application for a 404 permit from the U.S. Army Corps of Engineers or 401 Water Quality Certification from the Department of Environmental Protection.
	b. abo	Provide evidence (e.g., record of date subdivision lot was recorded) supporting the classification ove (use additional paper and/or attach appropriate documents, if necessary.)



Massachusetts Department of Environmental Protection

Bureau of Resource Protection - Wetlands

Signature of Representative (if any)

Sudbury City/Town

WPA Form 1- Request for Determination of Applicability

Massachusetts Wetlands Protection Act M.G.L. c. 131, §40

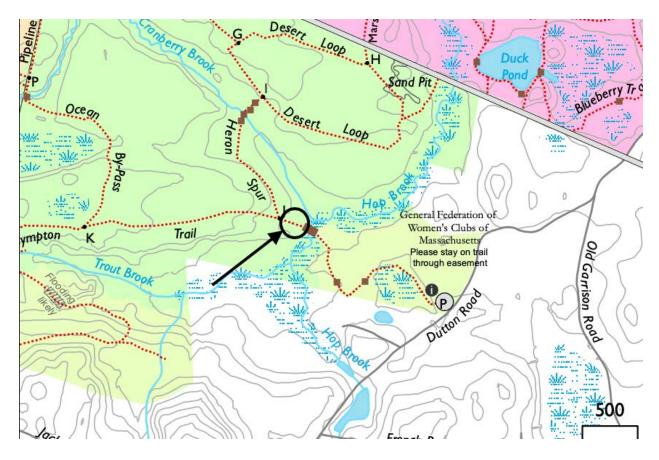
D. Signatures and Submittal Requirements

I hereby certify under the penalties of perjury that the foregoing Request for Determination of Applicability and accompanying plans, documents, and supporting data are true and complete to the best of my knowledge.

I further certify that the property owner, if different from the applicant, and the appropriate DEP Regional Office were sent a complete copy of this Request (including all appropriate documentation) simultaneously with the submittal of this Request to the Conservation Commission.

Failure by the applicant to send copies in a timely manner may result in dismissal of the Request for Determination of Applicability.

Name and address of the property owner:	
Sudbury Valley Trustees	
Name	
18 Wolbach Road	
Mailing Address	
Sudbury	
City/Town	
MA	01776
State	Zip Code
Signatures: I also understand that notification of this Request in accordance with Section 10.05(3)(b)(1) of the W	will be placed in a local newspaper at my expense Vetlands Protection Act regulations.
Signature of Applicant	4 22 20 U
Walkey, fry lin	4/23/2021



The boardwalk is located after the bridge crossing Hop Brook off Dutton Rd and near the Women's Federation.



This is the current way that the boards are laid and secured.




This is one end of the boardwalk where it meets the bridge.



This is the other end of the boardwalk, showing the base, as well as the 2 planks for each section that will be removed.



Here is a more recent photo where you can see the entirety of the boardwalk.



Here you see the path where we may extend the boardwalk. It gets muddy where the boardwalk ends and people often go around it in the woods to the left.



This photo shows our prototype with 3 boards on it.

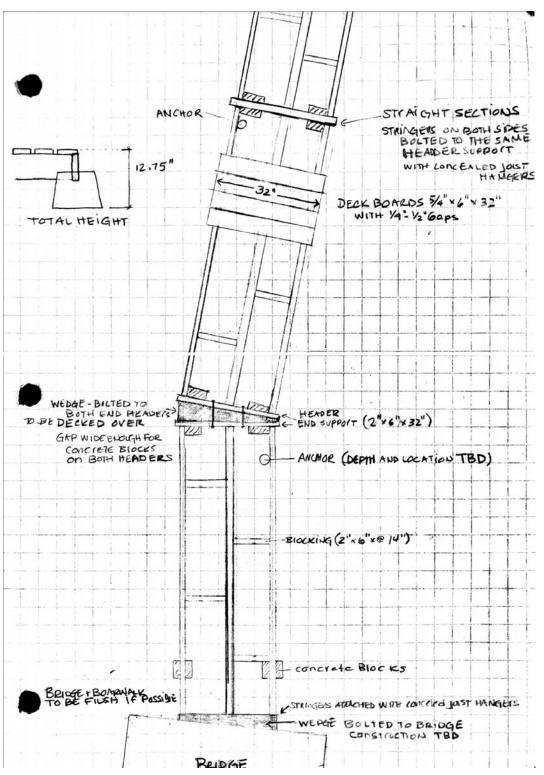
There's our ladder-like box with staggered cross supports.

There are 4 of the cross supports in the ladder structure and the ends are atop concrete blocks.

This has no tipping issues with even one section, much less when all of them are connected.



This is The prototype with most of the decking attached. It weighs around 150 lbs which could be carried with four people where we can't use the cart.



Here is the current design. How the wedges are built is TBD.