

Important:

forms on the computer, use

Note: Before completing this form consult your local Conservation Commission regarding any municipal bylaw or ordinance.

only the tab key to move your cursor - do not use the return key.

Massachusetts Department of Environmental Protection Bureau of Resource Protection - Wetlands

WPA Form 3 – Notice of Intent

Provided by MassDEP: MassDEP File Number **Document Transaction Number** City/Town

Massachusetts Wetlands Protection Act M.G.L. c. 131, §40


A. General Information When filling out

1. Project Location (Note: electronic filers will click on button to locate project site):

	29 Hudson Rd.		Sudbury	01776			
	a. Street Address		b. City/Town	c. Zip Code			
	Latitude and Longitu	ido:	42.382387	-71.414856			
	Latitude and Longitt	ue.	d. Latitude	e. Longitude			
	H09		0002				
	f. Assessors Map/Plat Nu	umber	g. Parcel /Lot Number				
2.	Applicant:						
	Wayne		Barme				
	a. First Name		b. Last Name				
	Wayne's Drains, Inc	;					
	c. Organization						
	36 Grant Ave						
	d. Street Address						
	Burlington		MA	01803			
	e. City/Town		f. State	g. Zip Code			
	617-592-2924	781-272-2999	Wayne@waynesdrain	is.com			
	h. Phone Number	i. Fax Number	j. Email Address				
3.	Property owner (required if different from applicant): Check if more than one owner						
	29 HUDSON ROAD, LLC						
	a. First Name	1 6460	b. Last Name				
	c/o Stetson Manage	ment & Development L					
	c. Organization						
	875 Main St. Floor 2	P-B					
	d. Street Address						
	Cambridge		MA	02139			
	e. City/Town		f. State	g. Zip Code			
	617-252-7400	617-908-8807	Barry@StetsonMD.co				
	h. Phone Number	Mobile	j. Email address				
4.	Representative (if an	ny):					
	a. First Name		b. Last Name				
	d. Filot Namo		D. Edot Hamo				
	c. Company						
	d. Street Address						
	e. City/Town		f. State	g. Zip Code			
	h. Phone Number	i. Fax Number	j. Email address				
5.	Total WPA Fee Paid (from NOI Wetland Fee Transmittal Form):						
	220	97.50	0 10 1	22.50			
	a. Total Fee Paid			City/Town Fee Paid			
ev. 2/	8/2018		1 4 m 3 - 1 - 3 - 1 - 1 - 1 - 1 - 1 - 1 - 1 -	Page 1 of			
			W AL				



WPA Form 3 – Notice of Intent



Massachusetts Wetlands Protection Act M.G.L. c. 131, §40

City/	Town

A.	General Information (continued)			
6.	General Project Description: Install New Pump Chamber			
				· · · · · · · · · · · · · · · · · · ·
7a.	Project Type Checklist: (Limited Project Types see	Sec	tion	A. 7b.)
	1. 🔲 Single Family Home	2.		Residential Subdivision
	3. Commercial/Industrial	4.		Dock/Pier
	5. Utilities	6.		Coastal engineering Structure
	7. Agriculture (e.g., cranberries, forestry)	8.		Transportation
	9. 🔲 Other			
7b.		.24 ed p	(coa: ojec	
	2. Limited Project Type			
	If the proposed activity is eligible to be treated as an CMR10.24(8), 310 CMR 10.53(4)), complete and at Project Checklist and Signed Certification.			

8. Property recorded at the Registry of Deeds for:

Middlesex	
a. County	b. Certificate # (if registered land)
58156	562
c. Book	d. Page Number

B. Buffer Zone & Resource Area Impacts (temporary & permanent)

- 1. X Buffer Zone Only Check if the project is located only in the Buffer Zone of a Bordering Vegetated Wetland, Inland Bank, or Coastal Resource Area.
- 2. Inland Resource Areas (see 310 CMR 10.54-10.58; if not applicable, go to Section B.3, Coastal Resource Areas).

Check all that apply below. Attach narrative and any supporting documentation describing how the project will meet all performance standards for each of the resource areas altered, including standards requiring consideration of alternative project design or location.

Δ



WPA Form 3 – Notice of Intent

Massachusetts Wetlands Protection Act M.G.L. c. 131, §40

MassDEP-File Number	Provi	dediby	MassE)EP;		
	-					
		Massu	EPARIE	NUM	19 0	
		Doollas	21200000	A.R.		-

City/Town

B. Buffer Zone & Resource Area Impacts (temporary & permanent) (cont'd)

	<u>Resour</u>	rce Area	Size of Proposed Alteration	Proposed Replacement (if any)
For all projects affecting other	a. 🔲 b. 🔲	Bank Bordering Vegetated	1. linear feet	2. linear feet
Resource Areas, please attach a	v	Wetland	1. square feet	2. square feet
narrative explaining how the resource	c. 🗌	Land Under Waterbodies and	1. square feet	2. square feet
area was delineated.		Waterways	3. cubic yards dredged	
	Resour	ce Area	Size of Proposed Alteration	Proposed Replacement (if any)
	d. 🔲	Bordering Land Subject to Flooding	1. square feet	2. square feet
	e. 🗌	Isolated Land	3. cubic feet of flood storage lost	4. cubic feet replaced
		Subject to Flooding	1. square feet	
			2. cubic feet of flood storage lost	3. cubic feet replaced
	f. 🗌	Riverfront Area	1. Name of Waterway (if available) - spec	lfy coastal or inland
	2.	Width of Riverfront Area (check one):	
		25 ft Designated De	ensely Developed Areas only	
		100 ft New agriculture	iral projects only	
		200 ft All other proje	ects	
	3.	Total area of Riverfront Area	a on the site of the proposed projec	t: square feet
	4.	Proposed alteration of the F	Riverfront Area:	340015 1651
	a. (total square feet	b. square feet within 100 ft.	c. square feet between 100 ft. and 200 ft.
	5.	Has an alternatives analysis	s been done and is it attached to thi	is NOI? 🗌 Yes 🗌 No
	6. '	Was the lot where the activi	ity is proposed created prior to Aug	ust 1, 1996? 🗌 Yes 🗌 No
3	i. 🗌 Coa	astal Resource Areas: (See	310 CMR 10.25-10.35)	
	Note:	for coastal riverfront areas,	please complete Section B.2.f. ab	ove.



WPA Form 3 – Notice of Intent

Massachusetts Wetlands Protection Act M.G.L. c. 131, §40



City/Town

B. Buffer Zone & Resource Area Impacts (temporary & permanent) (cont'd)

Check all that apply below. Attach narrative and supporting documentation describing how the project will meet all performance standards for each of the resource areas altered, including standards requiring consideration of alternative project design or location.

	Resou	Irce Area	Size of Proposed Alteration	Proposed Replacement (if any)	
	a. 🗌	Designated Port Areas	Indicate size under Land Und	er the Ocean, below	
	b. 🔲	Land Under the Ocean	1. square feet		
			2. cubic yards dredged	-	
	c. 🔲	Barrier Beach	Indicate size under Coastal Be	aches and/or Coastal Dunes below	
	d. 🔲	Coastal Beaches	1. square feet	2. cubic yards beach nourishment	
	e. 🔲	Coastal Dunes	1. square feet	2. cubic yards dune nourishment	
			Size of Proposed Alteration	Proposed Replacement (if any)	
	f. 🔲	Coastal Banks	1. linear feet	-	
	g. 🗖	Rocky Intertidal Shores	1. square feet	-	
	h. 🔲	Salt Marshes	1. square feet	2. sq ft restoration, rehab., creation	
	i. 🗖	Land Under Salt Ponds	1. square feet		
			2. cubic yards dredged	-	
	j. 🗖	Land Containing Shellfish	1. square feet		
	k. 🗖	Fish Runs		nks, inland Bank, Land Under the ler Waterbodies and Waterways,	
			1. cubic yards dredged	-	
	I. 🗖	Land Subject to Coastal Storm Flowage	1. square feet		
4.					
	a. squar	e feet of BVW	b. square feet of	Salt Marsh	
5.	🗌 Pre	oject Involves Stream Cros	sings		
				· · · · · · · · · · · · · · · · · · ·	

Online Users: Include your document transaction number (provided on your receipt page) with all supplementary information you submit to the Department.

a. number of new stream crossings



WPA Form 3 – Notice of Intent

Massachusetts Wetlands Protection Act M.G.L. c. 131, §40

Number
10032

City/Town

C. Other Applicable Standards and Requirements

This is a proposal for an Ecological Restoration Limited Project. Skip Section C and complete Appendix A: Ecological Restoration Limited Project Checklists - Required Actions (310 CMR 10.11).

Streamlined Massachusetts Endangered Species Act/Wetlands Protection Act Review

 Is any portion of the proposed project located in Estimated Habitat of Rare Wildlife as indicated on the most recent Estimated Habitat Map of State-Listed Rare Wetland Wildlife published by the Natural Heritage and Endangered Species Program (NHESP)? To view habitat maps, see the Massachusetts Natural Heritage Atlas or go to http://maps.massgis.state.ma.us/PRI_EST_HAB/viewer.htm.

a 🗌 Yes 🖾 No	If yes, include proof of mailing or hand delivery of NOI to:
	Natural Heritage and Endangered Species Program Division of Fisheries and Wildlife
August 2017 b. Date of map	1 Rabbit Hill Road Westborough, MA 01581

If yes, the project is also subject to Massachusetts Endangered Species Act (MESA) review (321 CMR 10.18). To qualify for a streamlined, 30-day, MESA/Wetlands Protection Act review, please complete Section C.1.c, and include requested materials with this Notice of Intent (NOI); OR complete Section C.2.f, if applicable. If MESA supplemental information is not included with the NOI, by completing Section 1 of this form, the NHESP will require a separate MESA filing which may take up to 90 days to review (unless noted exceptions in Section 2 apply, see below).

c. Submit Supplemental Information for Endangered Species Review*

1.
Percentage/acreage of property to be altered:

(a) within wetland Resource Area

percentage/acreage

(b) outside Resource Area

percentage/acreage

- 2. Assessor's Map or right-of-way plan of site
- 2. D Project plans for entire project site, including wetland resource areas and areas outside of wetlands jurisdiction, showing existing and proposed conditions, existing and proposed tree/vegetation clearing line, and clearly demarcated limits of work **
 - Project description (including description of impacts outside of wetland resource area & (a) buffer zone)
 - (b) Photographs representative of the site

^{*} Some projects not in Estimated Habitat may be located in Priority Habitat, and require NHESP review (see http://www.mass.gov/eea/agencies/dfg/dfw/natural-heritage/regulatory-review/). Priority Habitat includes habitat for state-listed plants and strictly upland species not protected by the Wetlands Protection Act.

^{**} MESA projects may not be segmented (321 CMR 10.16). The applicant must disclose full development plans even if such plans are not required as part of the Notice of Intent process. wpaform3.doc • rev. 2/8/2018

Massachusetts Department of Environmental Protection

Bureau of Resource Protection - Wetlands

WPA Form 3 – Notice of Intent

Massachusetts Wetlands Protection Act M.G.L. c. 131, §40

led by M	assue	P:		
AassDEF	5 F2-0	lines ba		
Nassuer	- File N	umbe	F	
		saction		

City/Town

Pro

C. Other Applicable Standards and Requirements (cont'd)

(c) MESA filing fee (fee information available at

http://www.mass.gov/dfwele/dfw/nhesp/regulatory_review/mesa/mesa_fee_schedule.htm). Make check payable to "Commonwealth of Massachusetts - NHESP" and *mail to NHESP* at above address

Projects altering 10 or more acres of land, also submit:

(d) Vegetation cover type map of site

(e) Project plans showing Priority & Estimated Habitat boundaries

- (f) OR Check One of the Following
- Project is exempt from MESA review. Attach applicant letter indicating which MESA exemption applies. (See 321 CMR 10.14, <u>http://www.mass.gov/dfwele/dfw/nhesp/regulatory_review/mesa/mesa_exemptions.htm;</u> the NOI must still be sent to NHESP if the project is within estimated habitat pursuant to 310 CMR 10.37 and 10.59.)
- 2. Separate MESA review ongoing. a. NHESP Tracking # b. Date submitted to NHESP
- 3. Separate MESA review completed. Include copy of NHESP "no Take" determination or valid Conservation & Management Permit with approved plan.
- 3. For coastal projects only, is any portion of the proposed project located below the mean high water line or in a fish run?
 - a. X Not applicable project is in inland resource area only b. Yes No

If yes, include proof of mailing, hand delivery, or electronic delivery of NOI to either:

South Shore - Cohasset to Rhode Island border, and the Cape & Islands:


Division of Marine Fisheries -Southeast Marine Fisheries Station Attn: Environmental Reviewer 836 South Rodney French Blvd. New Bedford, MA 02744 Email: <u>DMF.EnvReview-South@state.ma.us</u> North Shore - Hull to New Hampshire border:

Division of Marine Fisheries -North Shore Office Attn: Environmental Reviewer 30 Emerson Avenue Gloucester, MA 01930 Email: <u>DMF.EnvReview-North@state.ma.us</u>

Also if yes, the project may require a Chapter 91 license. For coastal towns in the Northeast Region, please contact MassDEP's Boston Office. For coastal towns in the Southeast Region, please contact MassDEP's Southeast Regional Office.



WPA Form 3 – Notice of Intent



Massachusetts Wetlands Protection Act M.G.L. c. 131, §40

City/Town

C. Other Applicable Standards and Requirements (cont'd)

4. Is any portion of the proposed project within an Area of Critical Environmental Concern (ACEC)?

If yes, provide name of ACEC (see instructions to WPA Form 3 or MassDEP

Website for ACEC locations). Note: electronic filers click on Website.

Online Users:
Include your
document
transaction
number
(provided on your
receipt page)
with all
supplementary
Information you
submit to the
Department.

a. 🗍 Yes 🖾 No

a. 🗌 Yes 🖾 No

b. ACEC

6. Is any portion of the site subject to a Wetlands Restriction Order under the Inland Wetlands Restriction Act (M.G.L. c. 131, § 40A) or the Coastal Wetlands Restriction Act (M.G.L. c. 130, § 105)?

5. Is any portion of the proposed project within an area designated as an Outstanding Resource Water (ORW) as designated in the Massachusetts Surface Water Quality Standards, 314 CMR 4.00?

a.		Yes	\boxtimes	No	
----	--	-----	-------------	----	--

- 7. Is this project subject to provisions of the MassDEP Stormwater Management Standards?
 - a. Yes. Attach a copy of the Stormwater Report as required by the Stormwater Management Standards per 310 CMR 10.05(6)(k)-(q) and check if:
 - 1. Applying for Low Impact Development (LID) site design credits (as described in Stormwater Management Handbook Vol. 2, Chapter 3)
 - 2. A portion of the site constitutes redevelopment
 - 3. Proprietary BMPs are included in the Stormwater Management System.
 - b. 🛛 No. Check why the project is exempt:
 - 1. Single-family house
 - 2. Emergency road repair
 - 3. Small Residential Subdivision (less than or equal to 4 single-family houses or less than

or equal to 4 units in multi-family housing project) with no discharge to Critical Areas.

D. Additional Information

This is a proposal for an Ecological Restoration Limited Project. Skip Section D and complete Appendix A: Ecological Restoration Notice of Intent – Minimum Required Documents (310 CMR 10.12).

Applicants must include the following with this Notice of Intent (NOI). See instructions for details.

Online Users: Attach the document transaction number (provided on your receipt page) for any of the following information you submit to the Department.


- 1. USGS or other map of the area (along with a narrative description, if necessary) containing sufficient information for the Conservation Commission and the Department to locate the site. (Electronic filers may omit this item.)
- 2. Plans identifying the location of proposed activities (including activities proposed to serve as a Bordering Vegetated Wetland [BVW] replication area or other mitigating measure) relative to the boundaries of each affected resource area.



Massachusetts Department of Environmental Protection

Bureau of Resource Protection - Wetlands

WPA Form 3 – Notice of Intent



Massachusetts Wetlands Protection Act M.G.L. c. 131, §40

City/Town

D. Additional Information (cont'd)

3. Identify the method for BVW and other resource area boundary delineations (MassDEP BVW Field Data Form(s), Determination of Applicability, Order of Resource Area Delineation, etc.), and attach documentation of the methodology.

4. List the titles and dates for all plans and other materials submitted with this NOI.

Sudbury Square Drainage Plan		
a. Plan Title		
Sudbury Lawn & Landscape Desigr	1	
b. Prepared By	c. Signed and Stamped by	
03/08/2012	1" = 30'	
d. Final Revision Date	e. Scale	
	03-08-2012	
f. Additional Plan or Document Title	g. Date	
5. If there is more than one proper listed on this form.	rty owner, please attach a list of these property owners not	
6. Attach proof of mailing for Natu	ral Heritage and Endangered Species Program, if needed.	
7. Attach proof of mailing for Mass	sachusetts Division of Marine Fisheries, if needed.	
8. 🛛 Attach NOI Wetland Fee Transi	mittal Form	
Attach Stormwater Report if ne	Attach Stormwater Report if needed	

E. Fees

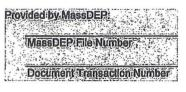
1. Fee Exempt: No filing fee shall be assessed for projects of any city, town, county, or district of the Commonwealth, federally recognized Indian tribe housing authority, municipal housing authority, or the Massachusetts Bay Transportation Authority.

Applicants must submit the following information (in addition to pages 1 and 2 of the NOI Wetland Fee Transmittal Form) to confirm fee payment:

4992	07-15-2019
2. Municipal Check Number	3. Check date
4994	07-15-2019
4. State Check Number	5. Check date
29 HUDSON ROAD, LLC	
6. Payor name on check: First Name	7. Payor name on check: Last Name



Massachusetts Department of Environmental Protection Bureau of Resource Protection - Wetlands WPA Form 3 – Notice of Intent



Massachusetts Wetlands Protection Act M.G.L. c. 131, §40

City/Town

F. Signatures and Submittal Requirements

I hereby certify under the penalties of perjury that the foregoing Notice of Intent and accompanying plans, documents, and supporting data are true and complete to the best of my knowledge. I understand that the Conservation Commission will place notification of this Notice in a local newspaper at the expense of the applicant in accordance with the wetlands regulations, 310 CMR 10.05(5)(a).

I further certify under penalties of perjury that all abutters were notified of this application, pursuant to the requirements of M.G.L. c. 131, § 40. Notice must be made by Certificate of Mailing or in writing by hand delivery or certified mail (return receipt requested) to all abutters within 100 feet of the property line of the project location.

1. Signature of Applicant 3. Signature of Property Owner (if different) 4. Date 5 Da tame 5. Signature of Representative (if any) 6. Date Stetson Management & Development LLC as agent for 29 Hudson Road LLC

For Conservation Commission:

Two copies of the completed Notice of Intent (Form 3), including supporting plans and documents, two copies of the NOI Wetland Fee Transmittal Form, and the city/town fee payment, to the Conservation Commission by certified mail or hand delivery.

For MassDEP:

One copy of the completed Notice of Intent (Form 3), including supporting plans and documents, one copy of the NOI Wetland Fee Transmittal Form, and a copy of the state fee payment to the MassDEP Regional Office (see Instructions) by certified mail or hand delivery.

Other:

If the applicant has checked the "yes" box in any part of Section C, Item 3, above, refer to that section and the Instructions for additional submittal requirements.

The original and copies must be sent simultaneously. Failure by the applicant to send copies in a timely manner may result in dismissal of the Notice of Intent.

